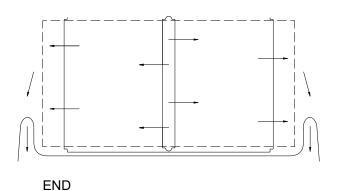
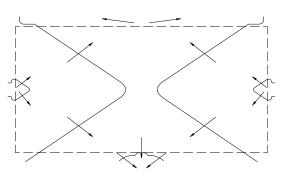
Drawing Title:

Drawing No:

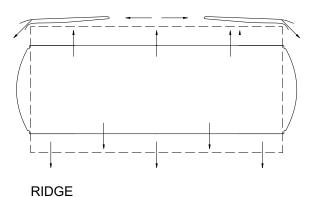
Optimal Drainage Patterns For Sports Fields

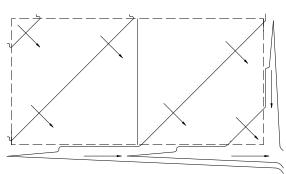
SCD-306



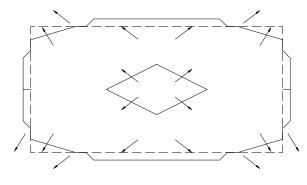


RIDGE





CORNER PITCH



HIGH POINT

LEGEND

SPORTS FIELD

DIRECTION OF SURFACE DRAINAGE

GRAPHIC REPRESENTATION OF CONTOUR LINE (NO SCALE)

NOTE:

ATHLETIC FIELDS, GRASSED: MAX. SLOPE 1.75%; MIN. SLOPE 1%; PREFERRED SLOPE 1.5%.

Revision:

Nov 16, 2020 DATE:

SCALE: N.T.S. GΖ DRAWN BY:

The City of Winnipeg

Planning, Property and Development Department Urban Planning and Design Division

Unit 15 - 30 Fort Street, Winnipeg, MB, R3C 4X5

