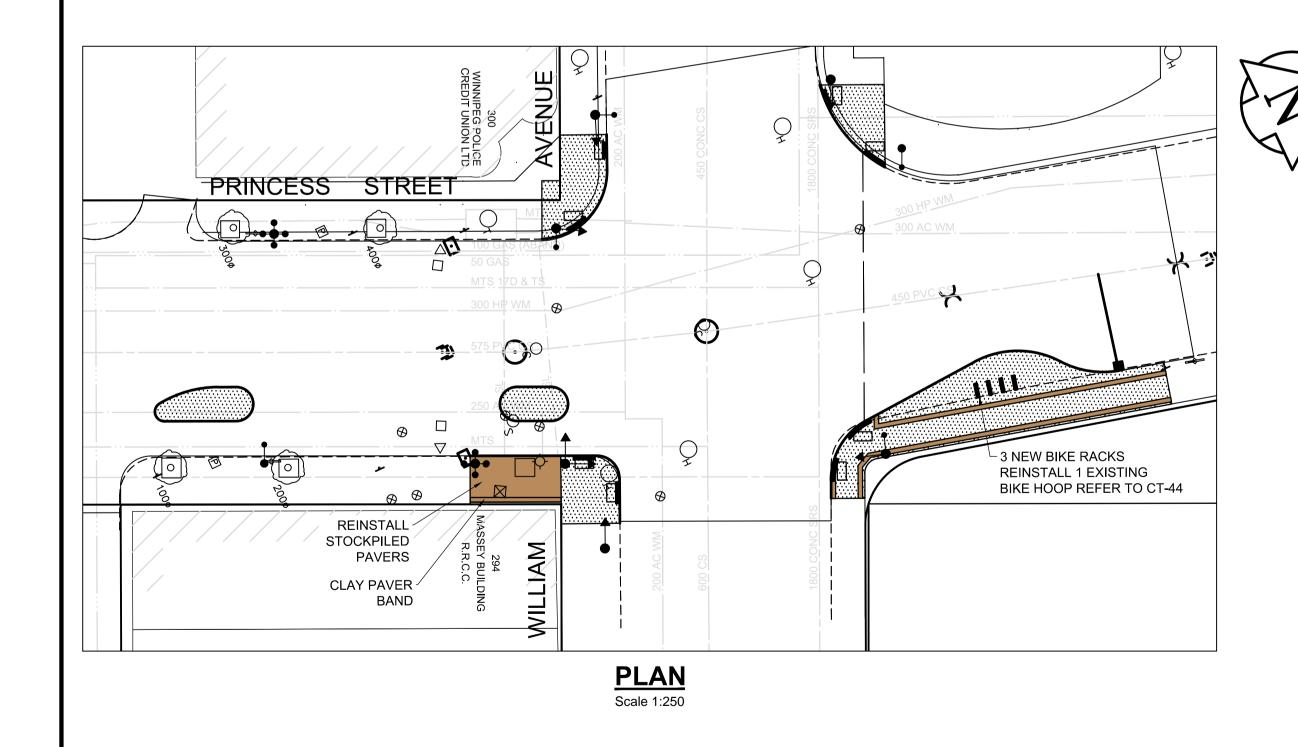


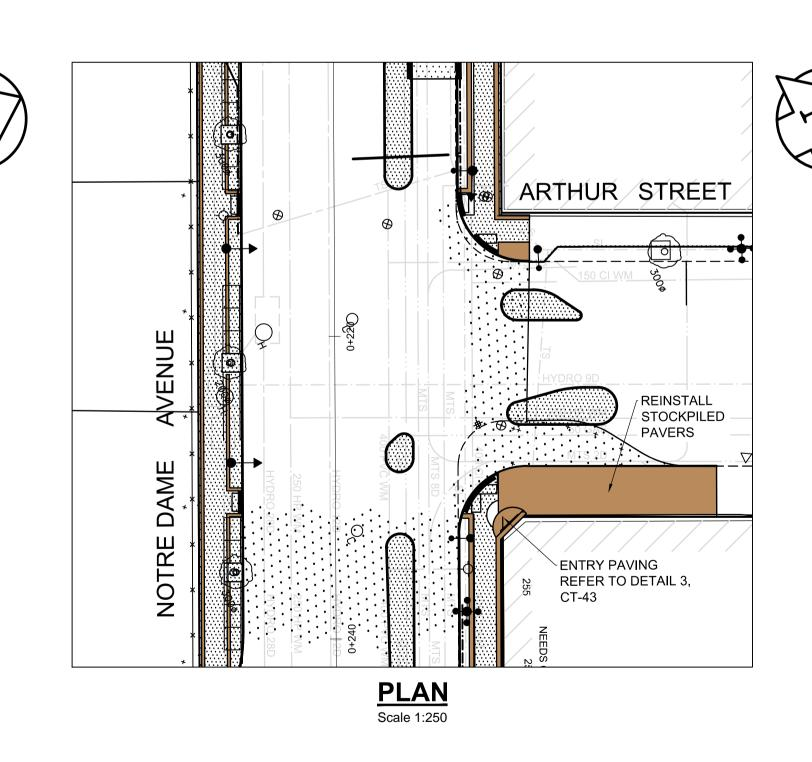
DETAIL 2, CT-43. TREE VAULTS: 3. TREE VAULT DETAILS - REFER TO CT-44. TREE PLANTING: 4. PLANTING LIST - REFER TO CT-39.

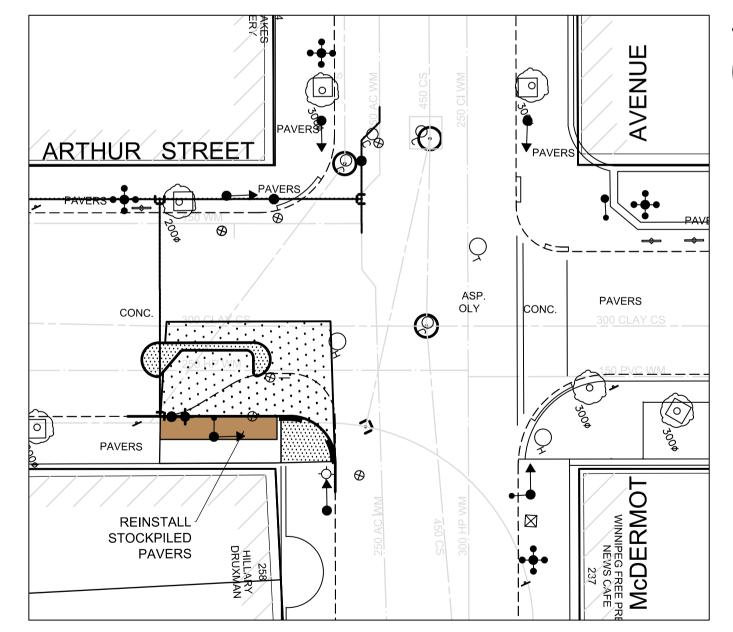
DAME AVENUE AND NORTH OF NOTRE DAME AVENUE TO BE CLAY PAVING PATTERN **A** REFER TO DETAIL 1, CT-43. 2. PAVING PATTERN SOUTH SIDE OF NOTRE DAME AVENUE AND GARRY STREET TO BE CONCRETE PAVING PATTERN **B** REFER TO

5. PLANTING DETAILS - REFER TO CT-44.

SITE AMENITIES 6. BIKE RACK LAYOUT - REFER TO CT-44.







Certificate of Authorization AECOM Canada Ltd. No. 4671 Date:_

PLAN
Scale 1:250

METRIC WHOLE NUMBERS INDICATE MILLIMETRES DECIMALIZED NUMBERS INDICATE METRES

150 mm W.M.	WATERMAIN	150 mm W.M.		HYDRO		×	မု PROFILE		LOCATION APPROVED	B.I
\$\dagger\$	HYDRANT	+		M.T.S.			NORTH GUTTER			EL
8	VALVE	8		CONCRETE	<u> </u>	—— <u> </u> ———	SOUTH GUTTER		UNDERGROUND STRUCTURES	
300mm L.D.S.	LAND DRAINAGE SEWER	300mm L.D.S.		ASPHALT		\Diamond	N/W PROPERTY LINE		SUPV. U/G STRUCTURES DATE	
250mm W.W.S.	WASTEWATER SEWER	250mm W.W.S.		PROPERTY LINE		\odot	S/E PROPERTY LINE		COMMITTEE DATE	
0	MANHOLE	•	-	SURVEY BAR			PAVING STONES		NOTE:	
	CATCH BASIN		235.750	ELEVATION	235.750		TURF SOD	* * * * * * *	LOCATION OF UNDERGROUND STRUCTURES AS	
∇	CATCH PIT	▼	©500ø	TREE	8		WOOD MULCH	0,0,0,0	SHOWN ARE BASED ON THE BEST INFORMATION AVAILABLE, BUT NO GUARANTEE IS GIVEN THAT	
‡	TRAFFIC SIGNAL POLE			SIDEWALK RAMP			BENCH		ALL EXISTING UTILITIES ARE SHOWN OR THAT	0
1	STREET LIGHT			CONCRETE SIDEWALK	·····	*	BIKE RACK		THE GIVEN LOCATIONS ARE EXACT. CONFIRMATION OF EXISTENCE AND EXACT	В
	GAS		* *	FENCE			PEDESTRIAN LIGHT POLE	o	LOCATION OF ALL SERVICES MUST BE	Α
EXISTING	LEGEND - PLAN	PROPOSED	EXISTING	LEGEND - PLAN	PROPOSED	EXISTING	LEGEND - PROFILE	PROPOSED	OBTAINED FROM THE INDIVIDUAL UTILITIES BEFORE PROCEEDING WITH CONSTRUCTION.	N

CATION APPROVED		. 38 - 035 S.W. Cor. Notre Dame Ave. N. Conc. found. No. 440 Ha 0.3 m below Tyndall Stone	argrave St., 1m	n W. &		A —		ENGINEER'S SEAL
DERGROUND STRUCTURES						AEC	.OM	orgi.
V. U/G STRUCTURES DATE								£ L. JOY VIBERG
TE:					DESIGNED BY	LJV	CHECKED BY	member no. 125
ATION OF UNDERGROUND STRUCTURES AS WN ARE BASED ON THE BEST INFORMATION LABLE. BUT NO GUARANTEE IS GIVEN THAT					DRAWN BY	LJV	APPROVED BY	one,
EXISTING UTILITIES ARE SHOWN OR THAT	0	ISSUED FOR TENDER	2018/02/26	LJV	HOR, SCALE:	1:250	RELEASED FOR	14016 ageogo
GIVEN LOCATIONS ARE EXACT. FIRMATION OF EXISTENCE AND EXACT	В	RE-ISSUED FOR REVIEW	2018/01/29	LJV	VERTICAL:	1.230	CONSTRUCTION BY:	CONCLUTANT DRAWING NO
ATION OF ALL SERVICES MUST BE	Α	ISSUED FOR REVIEW	2017/11/27	LJV				CONSULTANT DRAWING NO.
AINED FROM THE INDIVIDUAL UTILITIES ORE PROCEEDING WITH CONSTRUCTION	NO.	REVISIONS	DATE	BY	DATE	2018/02/26	DATE	CT-38

0	THE	CIT	Y	ΟF	WI	NN	ΙP	E
innipeg	PUBLIC	WORKS	DE	PARTI	JENT			
mmpeg	ENGINE	ERING D	IVIS	ION				

DOWNTOWN BIKE LANE SYSTEM	CITY DRAWING NUMBER P-3495-38				
AND STREET IMPROVEMENT	SHEET OF 45				
STREETSCAPING PLAN PRINCESS STREET AND ARTHUR STREET NOTRE DAME AVENUE TO WILLIAM AVENUE					