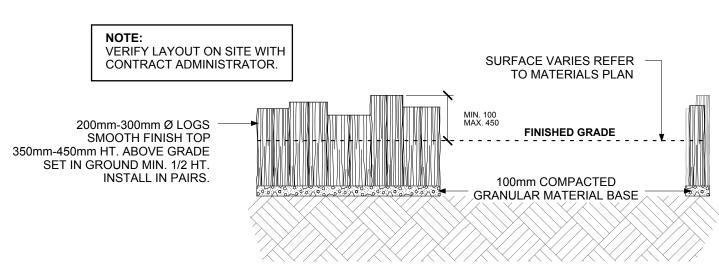
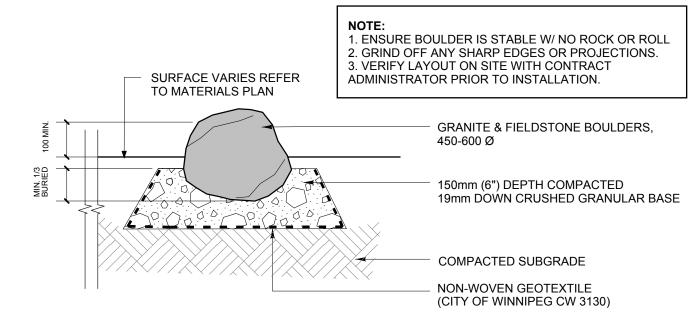


1 SAFETY SURFACING & WOOD TIMBER EDGE DETAIL
L 2.1 1:20

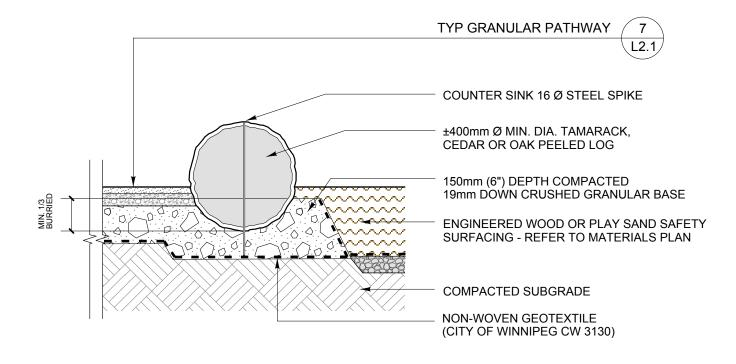


LOG STUMP "WIGGLE WALL"

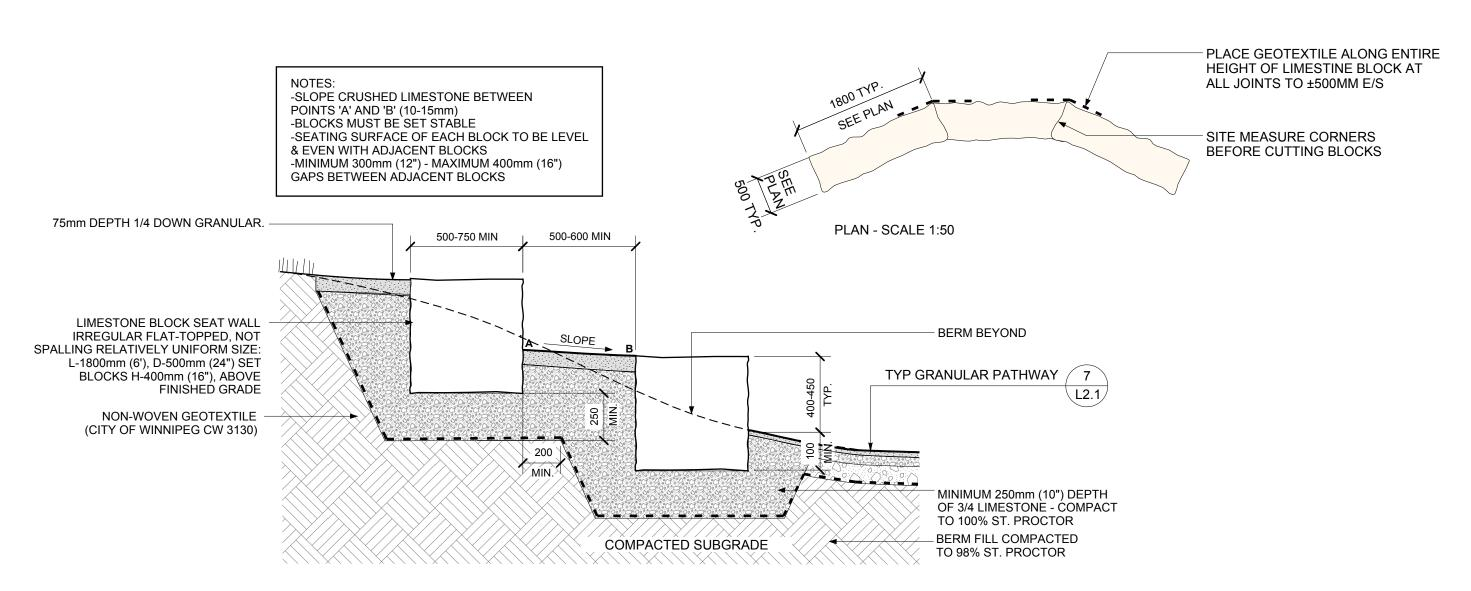


BOULDER DETAIL

1:15



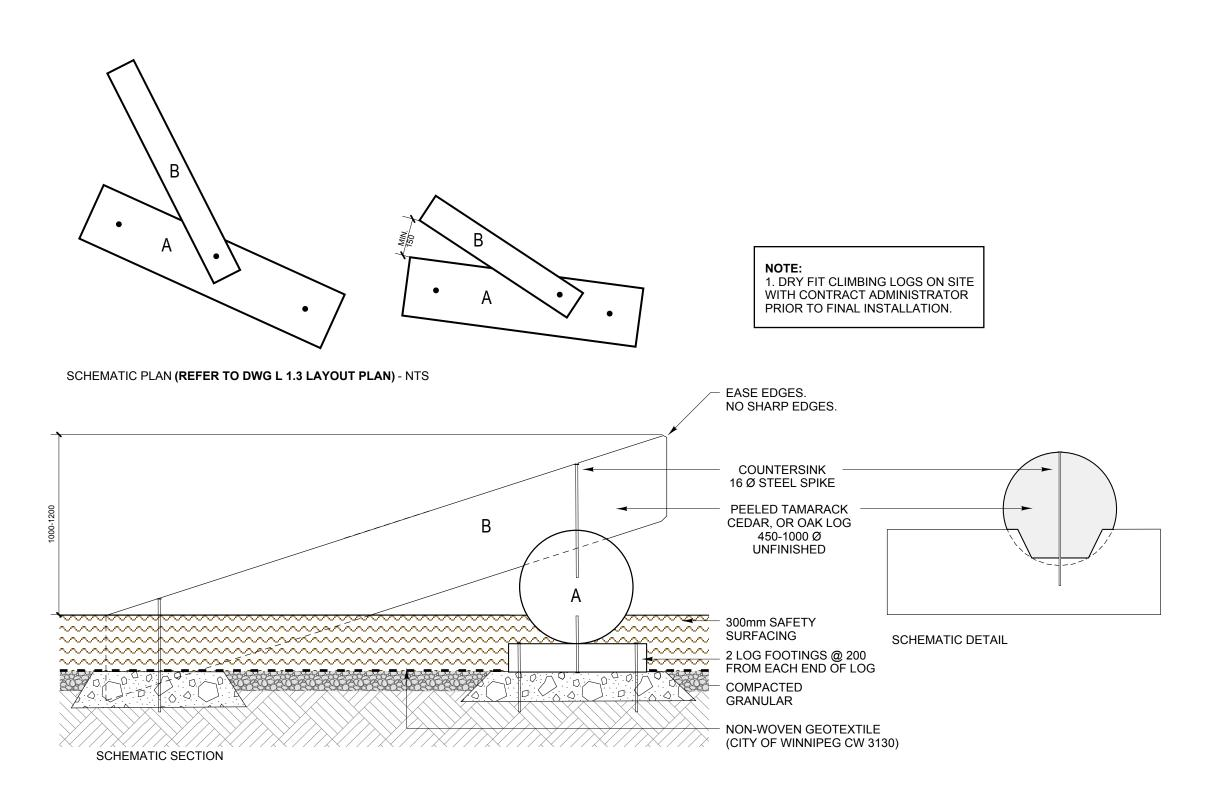
LOG RETAINING WALL DETAIL
1:15



5 LIMESTONE SEATING DETAIL

CLIMBING LOG DETAIL

L 2.1 / 1:20



COMPACTED FILL
PLACE IN 150 LIFTS MAX.

MINERAL SOD ON
100 DEPTH TOPSOIL

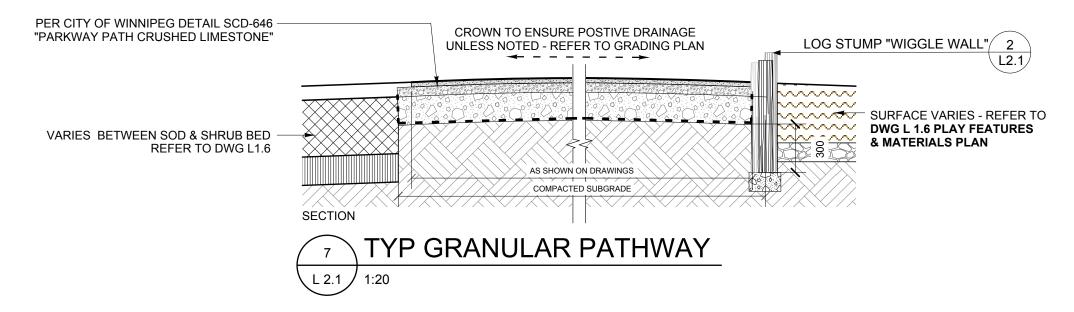
BLEND INTO
EXISTING GRADE

EXISTING GRADE

EXISTING SUBGRADE

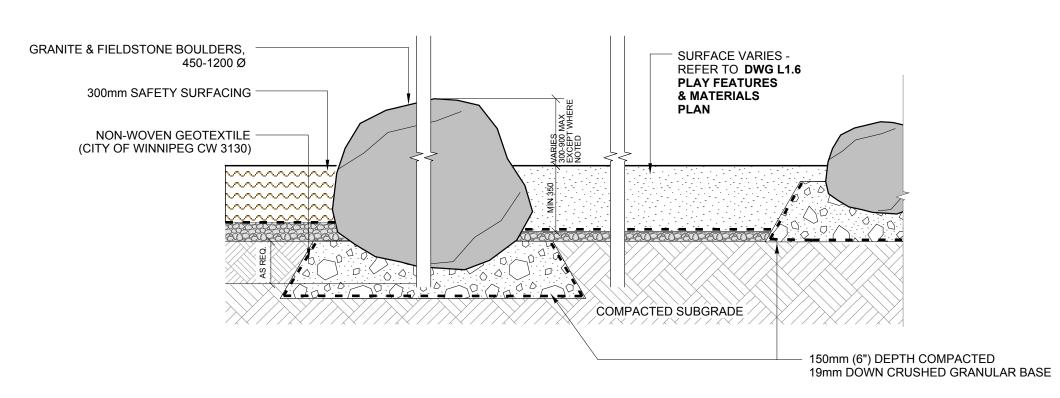
6 BERM DETAIL
L 2.1 1:50

CULTIVATE EXISTING SOD & SCARIFY SOIL



NOTE:

1. ENSURE BOULDER IS STABLE W/ NO ROCK OR ROLL
2. GRIND OFF ANY SHARP EDGES OR PROJECTIONS.
3. VERIFY LAYOUT ON SITE WITH CONTRACT
ADMINISTRATOR PRIOR TO INSTALLATION.



9 CLIMBING BOULDER DETAIL
1:20

ISSUED FOR CONSTRUCTION	MAY 15, 2018
ISSUE NOTES	DATE

THIS DRAWING MUST NOT BE SCALED.

THE GENERAL CONTRACTOR SHALL VERIFY ALL DIMENSIONS, DATUMS AND LEVELS PRIOR TO COMMENCEMENT OF WORK. ALL ERRORS AND OMISSIONS TO BE REPORTED IMMEDIATELY TO THE LANDSCAPE ARCHITECT.

VARIATIONS & MODIFICATIONS TO WORK SHOWN ON THESE DRAWINGS SHALL NOT BE CARRIED OUT WITHOUT WRITTEN PERMISSION FROM THE LANDSCAPE ARCHITECT.

THIS DRAWING IS THE EXCLUSIVE PROPERTY OF THE LANDSCAPE ARCHITECTS AND CAN BE REPRODUCED ONLY WITH THE PERMISSION OF THE LANDSCAPE ARCHITECTS, IN WHICH CASE THE REPRODUCTION MUST BEAR THEIR NAME AS LANDSCAPE

PROFESSIONAL SEALS

Monica gresbrecht of Member No. 101

May 15/18.



PROJECT TITLE

ST. JOHN'S PARK REDEVELOPMENT - PHASE 1

1 FOWLER AVENUE WINNIPEG, MANITOBA

SHEET TITLE

NATURE PLAYGROUND "AREA B"

DETAILS SHEET 2

SCALE PROJECT No. 1:100 17-008 R-0	DRAWN RG	REVIEWED MG	L 2.1
l l			R-0

12:42 PM Tue, May 15, 2018