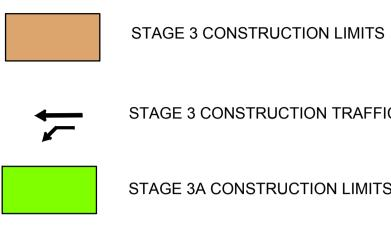


150 mm W.M.	WATERMAIN	150 mm W.M.		HYDRO		×	C PROFILE			I. 39-034 Conc Foundation	. & Saulteaux Cres., Tblt. in N. No. 737 Moray St., 2 m E. & 0.1				ENGINEER'S SEAL
¢	HYDRANT	+	··	M.T.S.	· · · · · · · · · · · · · · · · · · ·	<u>.</u>	LEFT GUTTER				cks of N.W Cor. of Bldg.				TOF 1
$\otimes$	VALVE	⊗		CONCRETE	<u>·····</u>	— — <u>·</u> — —	RIGHT GUTTER		UNDERGROUND STRUCTURES					COM	OVINCE OF MANIA
300mm L.D.S.	LAND DRAINAGE SEWER	300mm L.D.S.		ASPHALT		$\diamond$	LEFT PROPERTY LINE								at at a
250mm W.W.S.	WASTEWATER SEWER	250mm W.W.S.		PROPERTY LINE		$\bigcirc$	RIGHT PROPERTY LINE		SUPV. U/G STRUCTURES DATE COMMITTEE					- 1	— <i>╣ (</i> K.W. `
0	MANHOLE	•	<u></u>	SURVEY BAR					NOTE:				BC	CHECKED BY BC/KWR	
	CATCH BASIN		235.750	ELEVATION	235.750				LOCATION OF UNDERGROUND STRUCTURES AS						<b>1</b> \5.\ /
$\bigtriangledown$	CATCH PIT	▼	€ <b>3</b> 500ø	TREE					SHOWN ARE BASED ON THE BEST INFORMATION AVAILABLE. BUT NO GUARANTEE IS GIVEN			DRAWN BY	SS	APPROVED BY	
	JUNCTIONS			SIDEWALK RAMP					THAT ALL EXISTING UTILITIES ARE SHOWN OR				1:1000	RELEASED FOR	PROFESSIONAL
	CULVERT			CONCRETE SIDEWALK					THAT THE GIVEN LOCATIONS ARE EXACT.	ISSUED FOR TENDER	03/05/2018 BC	HOR. SCALE: VERTICAL:	1:1000 N/A	CONSTRUCTION BY:	
	GAS		××	FENCE					LOCATION OF ALL SERVICES MUST BE A OBTAINED FROM THE INDIVIDUAL UTILITIES	ISSUED FOR REVIEW	02/02/2018 BC	VERTICAL.	1.07.2		CONSULTANT DRAWING N
XISTING	LEGEND - PLAN	PROPOSED	EXISTING	LEGEND - PLAN	PROPOSED	EXISTING	LEGEND - PROFILE	PROPOSED	BEFORE PROCEEDING WITH CONSTRUCTION. NO.	REVISIONS	DATE BY	DATE		DATE	CT-15

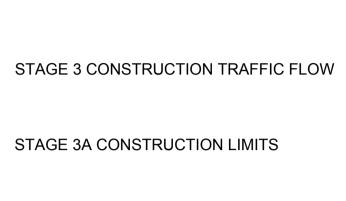
## **STAGE 4 CONSTRUCTION**



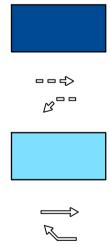


---

¥"-



STAGE 3A CONSTRUCTION TRAFFIC FLOW



STAGE 4 CONSTRUCTION LIMITS

STAGE 4 CONSTRUCTION TRAFFIC FLOW

STAGE 4B CONSTRUCTION LIMITS

STAGE 4B CONSTRUCTION TRAFFIC FLOW

			METRIC NUMBERS INDICATE MILLIMETRES
	Winnipeg	THE CITY OF WI PUBLIC WORKS DEPARTMENT ENGINEERING DIVISION	NNIPEG
<b>E</b>		2018/2019 INDUSTRIAL STREET	

FIFE STREET - INKSTER BOULEVARD TO CHURCH AVENUE PROPOSED STAGE 3 & 4 WORKS

RENEWAL PROGRAM

SHEET OF 47