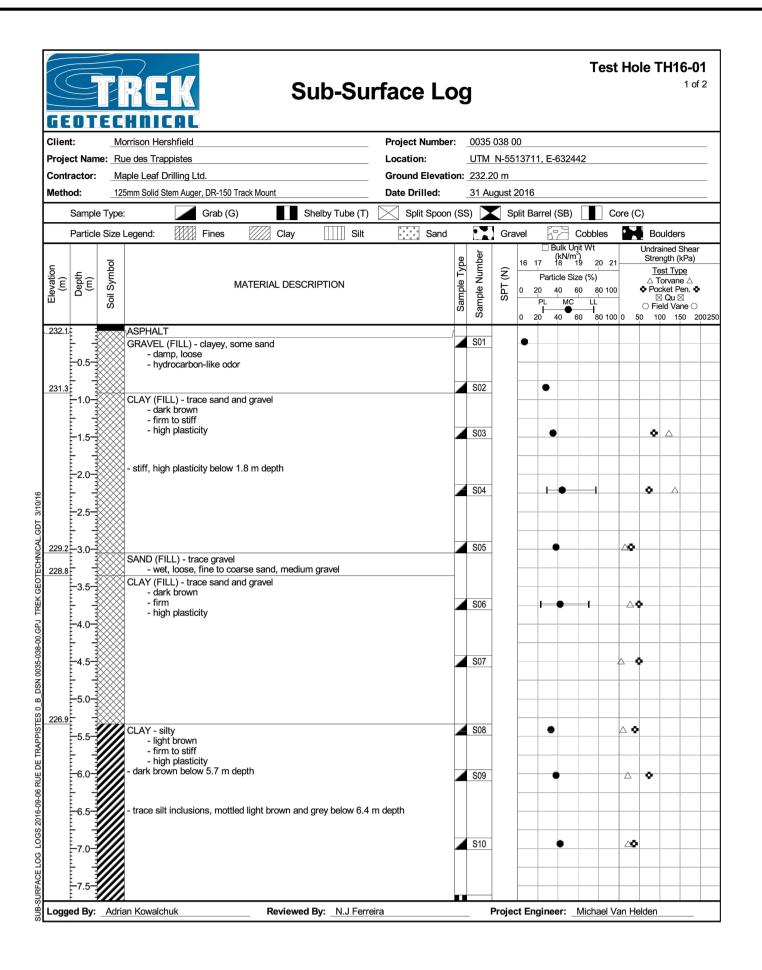





BOREHOLE LOG NOTES:

- REFER TO THE GEOTECHNICAL REPORT PREPARED BY TREK GEOTECHNICAL TITLED "PRELIMINARY DESIGN - RUE DES TRAPPISTES CULVERT REPLACEMENT" (1st REVISION)" DATED DECEMBER 6, 2016 FOR BOREHOLE CONTEXT AND INTERPRETATION.
- REFER TO SHEET 03 FOR LOCATIONS OF BOREHOLES IN PLAN VIEW.









BID OPPORTUNITY No. 698-2017



WHOLE NUMBERS INDICATE MILLIMETRES DECIMALIZED NUMBERS INDICATE METRES

LOCATION APPROVED UNDERGROUND STRUCTURES SUPR. U/G STRUCTURES COMMITTEE DATE	BM ELEV				m	!			PROFE
						MORRISON HERSHFIELD			4 Q
NOTE: LOCATION OF UNDERGROUND STRUCTURES AS SHOWN ARE BASED ON THE BEST					DESIGNED BY	DAN	CHECKED BY	BE	REGIST
INFORMATION AVAILABLE BUT NO GUARANTEE IS GIVEN THAT ALL EXISTING UTILITIES ARE SHOWN OR THAT THE GIVEN					DRAWN BY	MS	APPROVED BY	SAL	T AAR
LOCATIONS ARE EXACT. CONFIRMATION OF EXISTENCE AND EXACT LOCATION OF ALL SERVICES MUST BE OBTAINED FROM THE INDIVIDUAL UTILITIES BEFORE PROCEEDING WITH CONSTRUCTION.					HOR SCALE VERT SCALE DATE	N/A	RELEASED FOR CONSTRUCTION		C
	O No.	ISSUED FOR TENDER REVISIONS	17/09/15 YY/MM/DD	DAN BY			 DATE		516096





ENGINEERING DIVISION RUE DES TRAPPISTES AT WESTENDORF COULEE CULVERT REPLACEMENT AND

BOREHOLE LOGS

ROAD RECONSTRUCTION 04 22 DRAWING No.

PUBLIC WORKS DEPARTMENT

Y DRAWING NUMBER C372-17-04