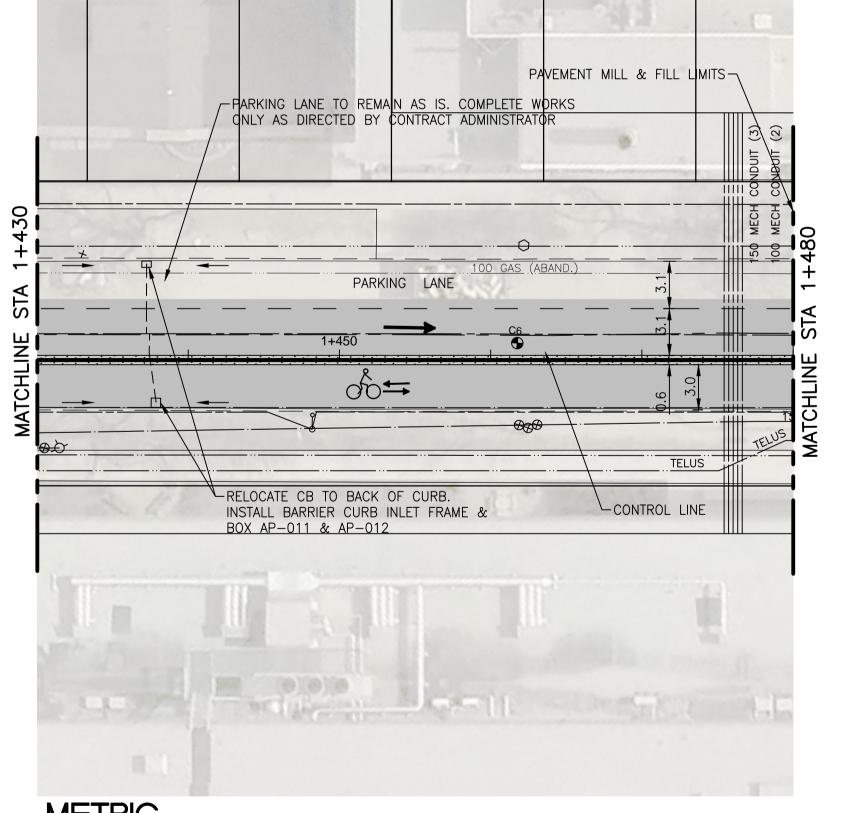
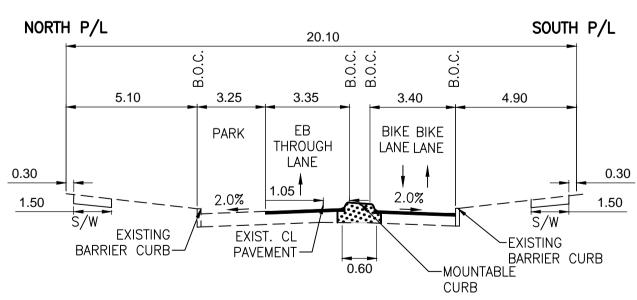


MCDERMOT AVENUE







WARNING


- IF POWER EQUIPMENT OR EXPLOSIVES ARE TO BE USED FOR EXCAVATION ON THIS PROJECT THE CONTRACTOR MUST:
- 1. NOTIFY THE GAS COMPANY OF THE PROPOSED LOCATION OF EXCAVATION.
- 2. TAKE PRECAUTION TO AVOID DAMAGE TO GAS
- COMPANY INSTALLATIONS SEE PROVINCIAL REGULATION 210/72 FOR DETAILS.
- 3. OBTAIN EXCAVATION PERMITS PRIOR TO CONSTRUCTION.
- <u>150 WM</u> <u>150 WM</u> WATERMAIN HYDRO ____ _____ -\-+ M.T.S. HYDRANT · · · · · CONCRETE \otimes Ø VALVE <u>300 LDS</u> LAND DRAINAGE SEWER <u>300 LDS</u> ASPHALT <u>250 WWS</u> WASTE WATER SEWER <u>250 WWS</u> CONCRETE SIDEWALK 0 BOREHOLE MANHOLE ۲ CATCH BASIN EASEMENT LINE ____ ____ CURB INLET/CATCH PII PROPERTY LINE ∇ ▼ CURB RENEWAL + SURVEY BAR TRAFFIC ARROW ELEVATION \rightarrow 31.334 SIDEWALK DETECTABLE GAS -----EXISTING LEGEND-PLAN PROPOSED EXISTING PROP LEGEND-PLAN

SECTION FROM STA 1+017 TO 1+480

NTS

Α

	LOCATION APPROVED UNDERGROUND STRUCTURES		B.M. ELEV.			Stantec 500 - 311 Portage Avenue, Winnipeg MB www.stantec.com			PRELIMINARY DRAWING		
	NOTE:					DESIGNED BY	D.L.	CHECKED BY	R.H.	ΝΟΤ ΤΟ ΒΕ	
	LOCATION OF UNDERGROUND STRUCTURES AS SHOWN ARE BASED ON THE BEST INFORMATION AVAILABLE BUT NO GUARANTEE IS GIVEN THAT ALL EXISTING UTILITIES ARE SHOWN OR THAT THE GIVEN LOCATIONS ARE EXACT. CONFIRMATION OF EXISTENCE AND EXACT LOCATION OF ALL SERVICES MUST BE OBTAINED FROM THE INDIVIDUAL UTILITIES					DRAWN BY	G.P.	APPROVED BY	S.B.C.	USED FOR CONSTRUCTION	
- F -						HOR. SCALE:	1:250	RELEASED FOR			
		0	ISSUED FOR TENDER	17.06.23	S.B.C.	VERTICAL:		CONSTRUCTION:		CONSULTANT DRAWING NO.	
OPOSED	D BEFORE PROCEEDING WITH CONSTRUCTION.		REVISIONS	DATE	BY	DATE 17.03.20		DATE		C2II	



GENERAL NOTES:

- 1. DESIGN GRADES ARE TO BE CONFIRMED ONCE PLANING HAS BEEN COMPLETED.
- ADJUST WATER VALVES TO MATCH FINAL GRADES. ADJUST PAVEMENT MANHOLE AND CATCHBASIN FRAMES 50mm 3.
- BELOW FINAL GRADE TO ACCOMMODATE A RISER RING FOR FINAL ASPHALT PAVING OPERATIONS WHERE REQUIRED. MAINTAIN TRAFFIC AS OUTLINED IN THE TRAFFIC 4.
- MANAGEMENT SPECIFICATION.
- CURB RENEWALS AS DIRECTED BY THE CONTRACT ADMINISTRATOR. RADII CURB RENEWAL ON INTERSECTING STREETS TO BE MODIFIED BARRIER CURB.
- CONSTRUCT CONCRETE REPAIRS AS DIRECTED BY THE CONTRACT 7. ADMINISTRATOR.
- ALL CONCRETE RENEWALS TO RECEIVE ASPHALT PATCHING PRIOR TO 8. ASPHALT OVERLAY. MAINTAIN 25-75mm OF REVEAL ON THE SIGNAL BASES. 9.
- 10. COMPLETE MILL AND 60mm ASPHALT OVERLAY.
- 11. SIDEWALK RENEWALS AS DIRECTED BY THE CONTRACT ADMINISTRATOR.
- 12. INSTALL DETECTABLE WARNING TILES AT INTERSECTIONS. 13. DIMENSIONS ON PLAN ARE TO GUTTER.



CITY DRAWING NUMBER

P3483-12

	KEY PLAN					
IARY NG	Winnipeg	THE CITY OF PUBLIC WORKS DEPARTM ENGINEERING DIVISION				
BE)R	2017 WALK/BI	KE INFRASTRUCTURE PROGRAM	SHEET OF 12 17			
DR TION	м	CAD FILE DRAWING NUMBER 07230c-210-903.dwg				

ARLINGTON STREET TO FURBY STREET

STA. I+280 TO I+480 MILL AND FILL