The City of Winnipeg Appendix G RFP No. 180-2017

Template Version: SrC120161104 - Consulting Services RFP

APPENDIX G – TACHE PROMENADE CONCEPTUAL PLAN

TACHE PROMENADE: from Esplanade Riel to Rue Despins



SAINT-BONIFACE RIVERTRAIL

Multiple-themed interpretive walking trail loop linking Saint-Boniface to The Forks







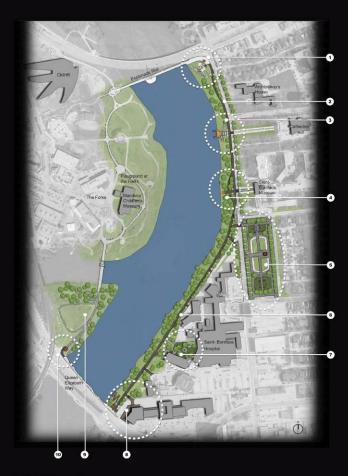








Active Lifestyle Aboriginal + Métis History Healing Gardens + Traditional Healing + Medicinal Plants Todd Brisan Rock Scul



1 'Community Spirit' Gateway

2 Taché Promenade Expansion + Streetscaping (from Provencher to Rue Despins)



Bishaps' Plaza and Tashé Dock Enhancement



4 Grey Nuns' Lantern of Guidance' Sculpture and Tree Top Lookout



5 Gardens of Healing and Hope - La Vérendrye Park Enhancements



Rivertrail Loop and Pathway Connection



Active Living Pathway and Rest Stops



7 Saint Roniface Housital Healing Gardon



Dominion Centre Re-development Opportunity
Re-orient public amenities to take better advantage of riverfront

9 Future Aboriginal Interpretive Heritage

10 South Point Gateway & Connection to The Forks

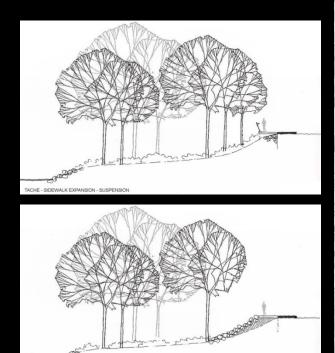




- Expand the width of the Taché Promenade
- Create a multi-use pathway
- 2.5 km loop promoting healthy and active lifestyles

TACHE - SIDEWALK EXPANSION - BANK STABILIZATION

• Take advantage of spectacular views

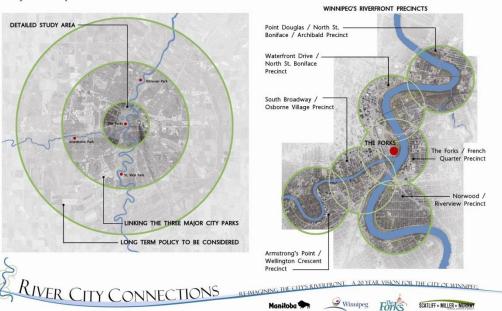






Report Adopted and Approved by Council as "A Guideline for Waterfront Development"

Project Scope



SCATLIFF + MILLER + MURRAY

SAINT BONIFACE & THE FORKS

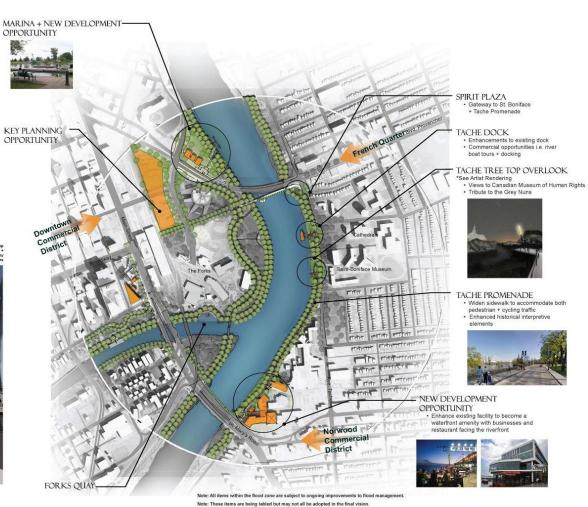




CONNECTIVITY: THE FORKS TRAIL + WINTER CROSSINGS + SCENIC DRIVE



TACHE TREE TOP OVERLOOK



Pages on the St. Boniface & Forks Precinct from the report: Go to the Waterfront

Taché Promenade Conceptual Master Plan



Plan View of the Tree Top Lookout



Perspective View: from the Tree Top Lookout toward Esplanade Riel and the Canadian Museum for Human Rights

