Appendix B

Site Photos



Figure 1 - Mission Trunk weir manhole, facing east



Figure 2 - Mission Trunk weir manhole, facing west



Figure 3 - Mission Flood Pumping Station, facing west



Figure 4 – Mission Trunk, upstream of weir manhole, facing west



Figure 5 – Mission Trunk, 5.1m downstream of weir manhole, facing west



Figure 6 – Mission Trunk, 7.6m downstream of weir manhole, facing west



Figure 7 – Mission Trunk, 31.1m downstream of weir manhole, facing west



Figure 8 – Selkirk Ave Trunk and Austin Street North, facing east



Figure 9 – O/S No. 125 Selkirk Avenue, at manhole MH00012339, facing east



Figure 10 – Selkirk Avenue looking at manhole MH00012339, facing west



Figure 11 – Selkirk Avenue looking at manhole MH00012339, facing south



Figure 12 – Selkirk Ave Trunk, 5.0m downstream of MH00012279, facing east




Figure 13 – Selkirk Ave Trunk, 15.9m downstream of MH00012279, facing east



Figure 14 – Selkirk Ave Trunk, 30.3m downstream of MH00012279, facing east




Figure 15 – Selkirk Ave Trunk, 104.3m downstream of MH00012279, facing east




Figure 16 – Selkirk Ave Trunk, 118.9m downstream of MH00012279, facing east




Figure 17 – Selkirk Ave Trunk, 120.2m downstream of MH00012279, facing east