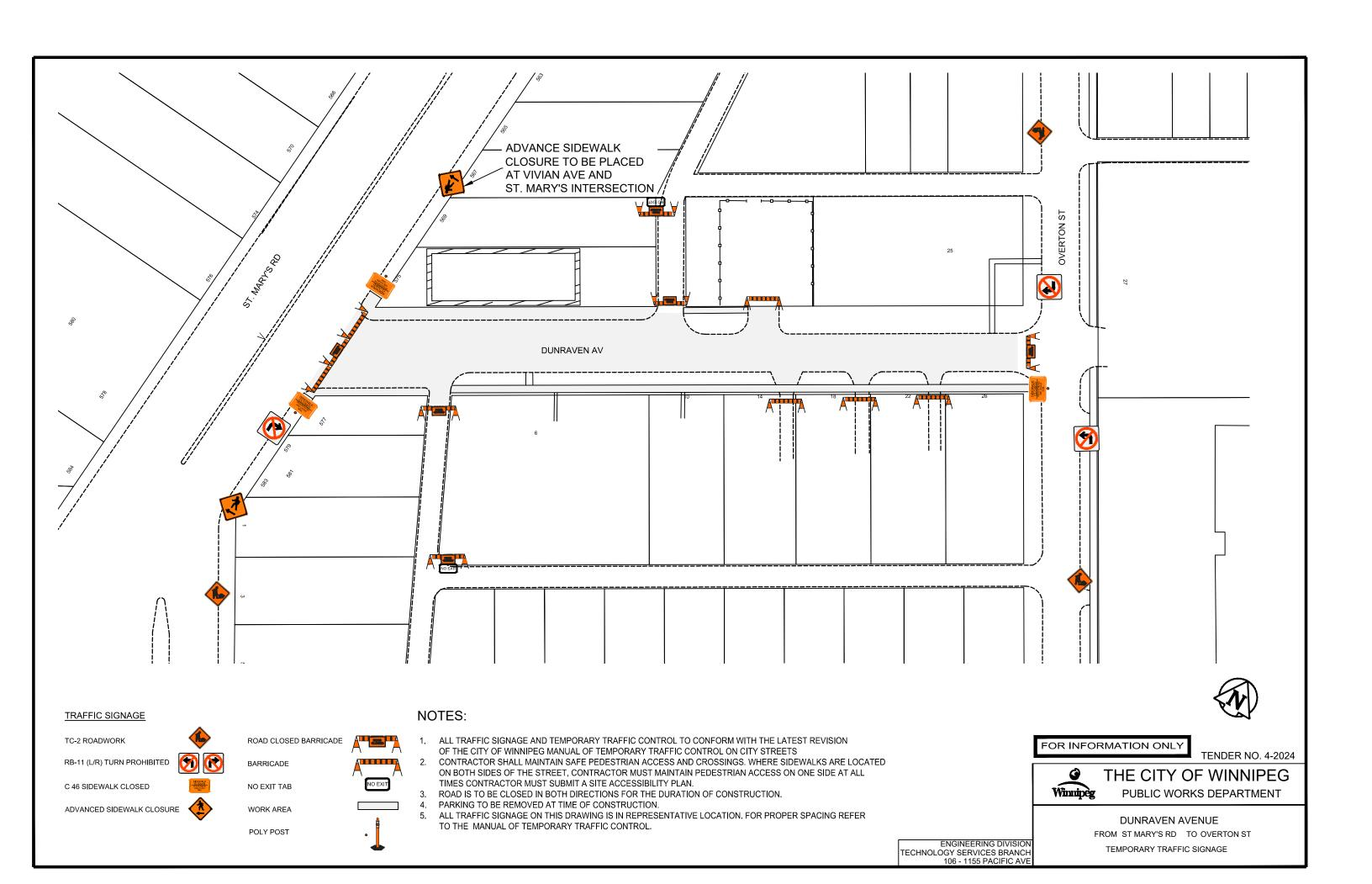
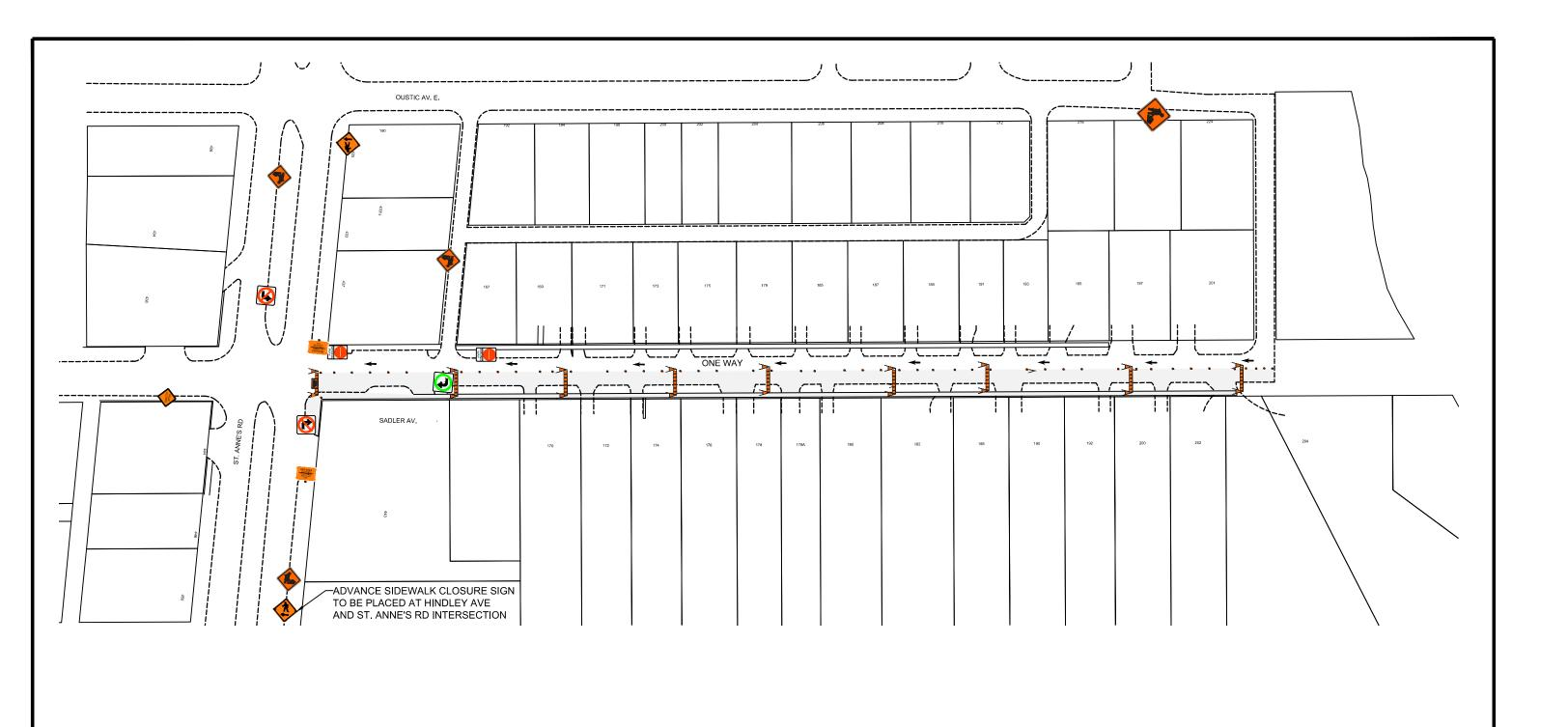
Template Version: eC2023 07 27 - Const Road Works

APPENDIX 'I' - TRAFFIC SIGNAGE DRAWINGS





#### TRAFFIC SIGNAGE

TC-2 ROADWORK

RB-11 (L/R) TURN PROHIBITED C 46 SIDEWALK CLOSED

WRONG WAY SIGN

ROAD CLOSED SIGN

RB-14R RIGHT TURN ONLY



ROAD CLOSED BARRICADE

TRAFFIC DIRECTION

ADVANCED SIDEWALK CLOSURE

WORK AREA

POLY POST

- ALL TRAFFIC SIGNAGE AND TEMPORARY TRAFFIC CONTROL TO CONFORM WITH THE LATEST REVISION OF THE CITY OF WINNIPEG MANUAL OF TEMPORARY TRAFFIC CONTROL ON CITY STREETS.
- CONTRACTOR SHALL MAINTAIN SAFE PEDESTRIAN ACCESS AND CROSSINGS. WHERE SIDEWALKS ARE LOCATED ON BOTH SIDES OF THE STREET, CONTRACTOR MUST MAINTAIN PEDESTRIAN ACCESS ON ONE SIDE AT ALL TIMES. CONTRACTOR MUST SUBMIT A SITE ACCESSIBILITY PLAN.
- CONSTRUCTION TO BE COMPLETED LANE AT A TIME WITH TRAFFIC TO BE MAINTAINED IN ONE DIRECTION. WHEN CONSTRUCTION IS COMPLETE IN FIRST LANE, TRAFFIC WILL BE MOVED TO THE COMPLETED LANE AND TRAFFIC CONTROL MIRRORED.
- 4. PARKING TO BE REMOVED AT TIME OF CONSTRUCTION.
- 5. ALL TRAFFIC SIGNAGE ON THIS DRAWING IS IN REPRESENTATIVE LOCATION. FOR PROPER SPACING REFER TO THE MANUAL OF TEMPORARY TRAFFIC CONTROL.



FOR INFORMATION ONLY

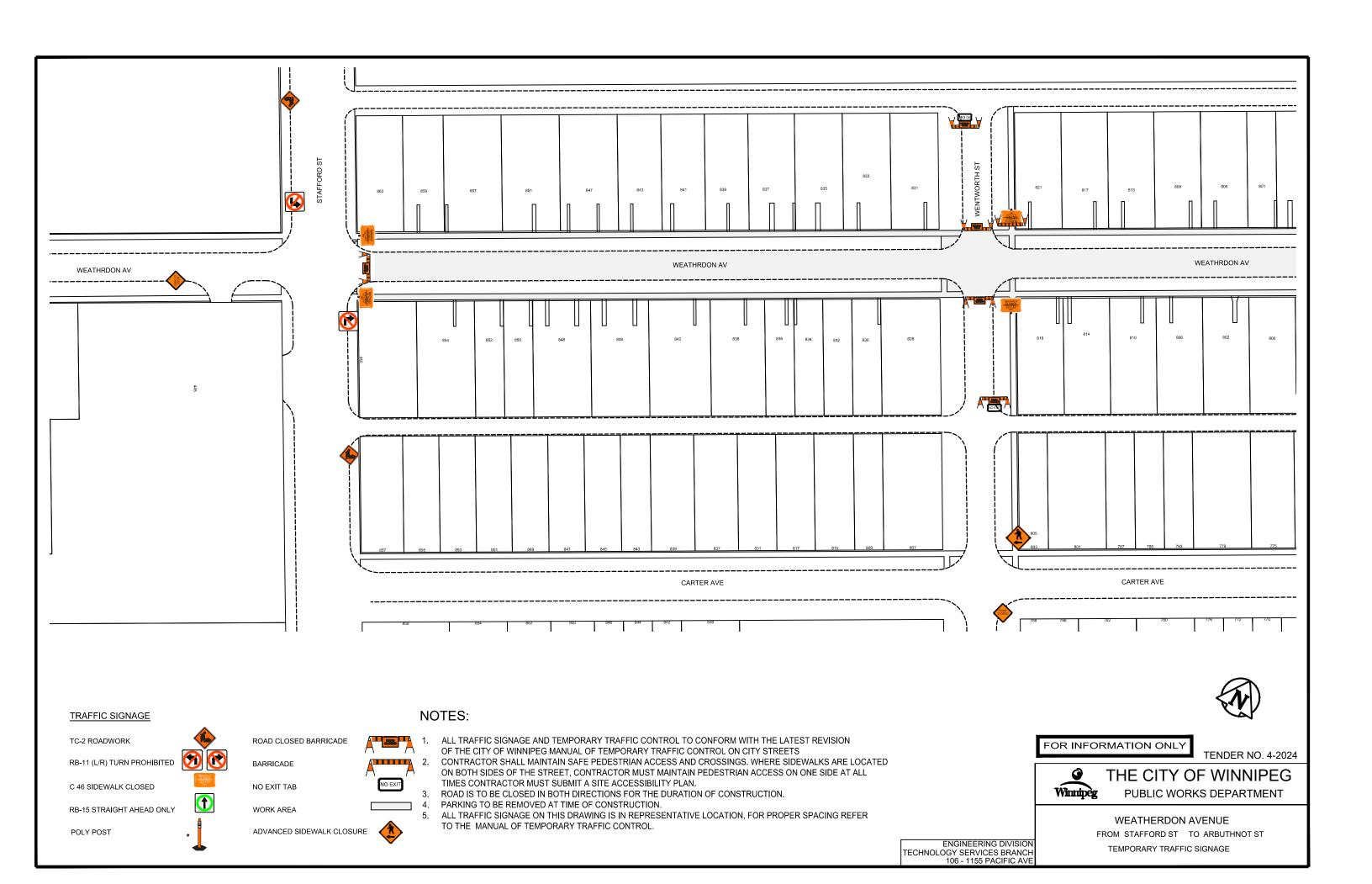
TENDER NO. 4-2024

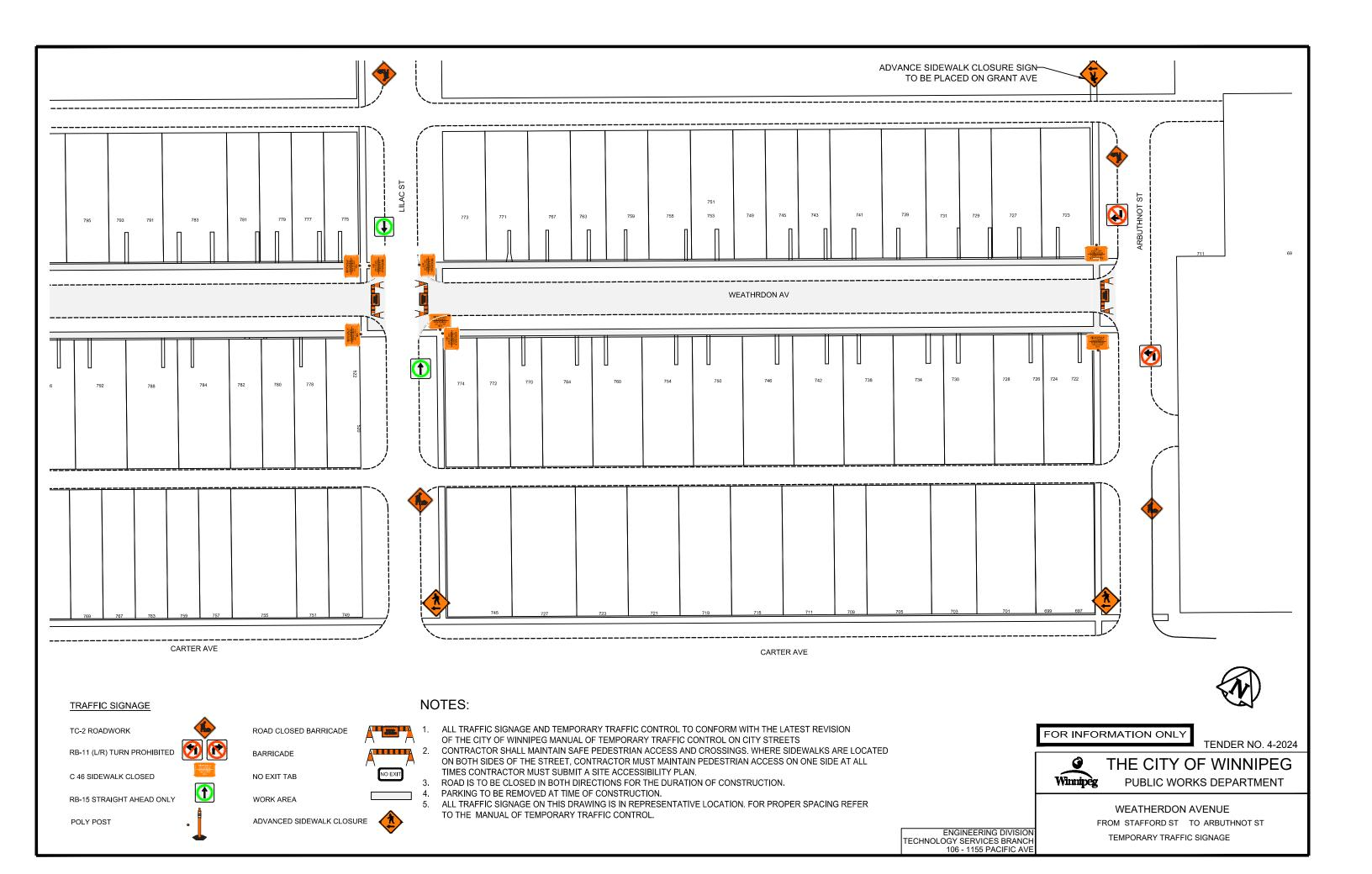


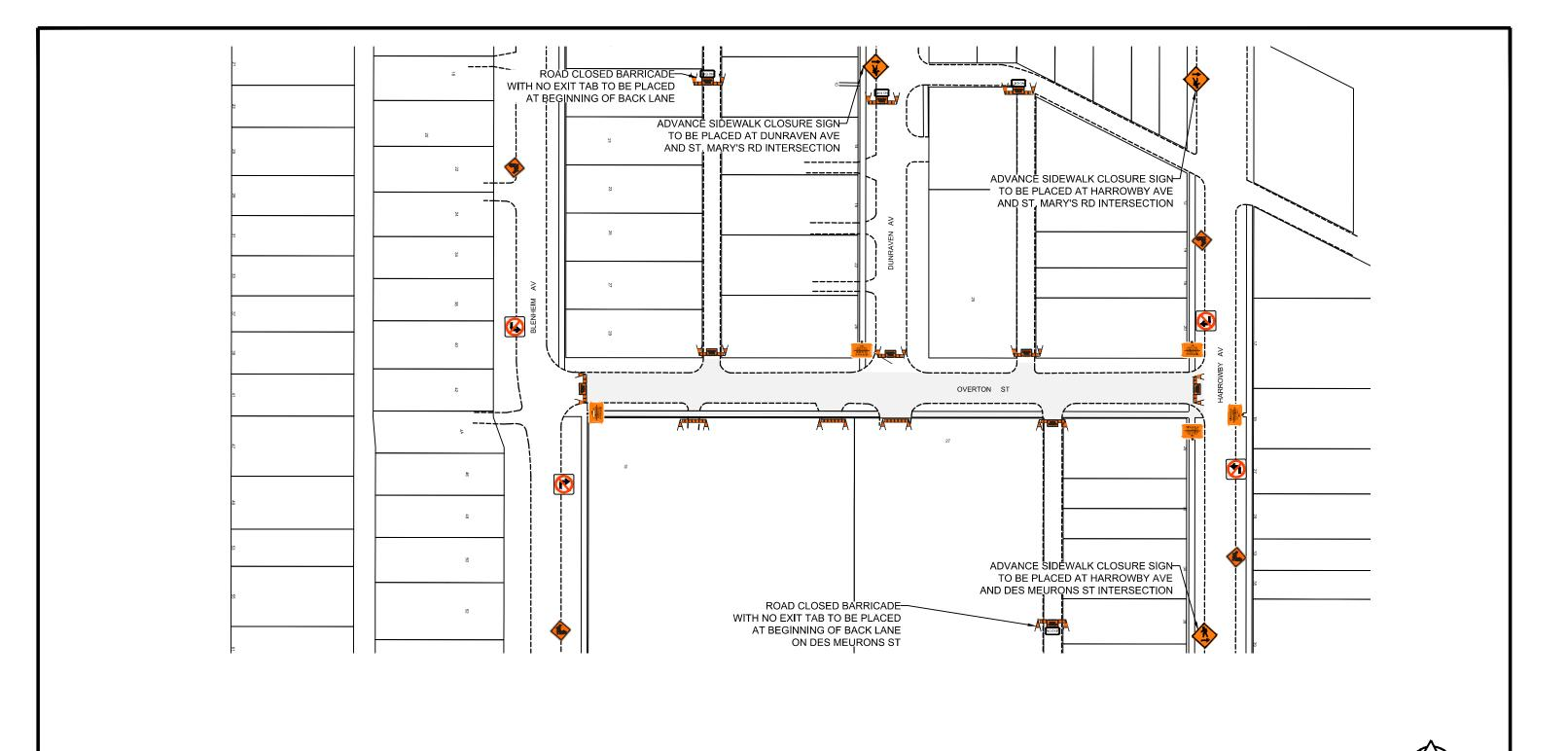
THE CITY OF WINNIPEG PUBLIC WORKS DEPARTMENT

SADLER AVENUE FROM ST. ANNE'S RD TO END TEMPORARY TRAFFIC SIGNAGE

ENGINEERING DIVISION TECHNOLOGY SERVICES BRANCH







#### TRAFFIC SIGNAGE

TC-2 ROADWORK

RB-11 (L/R) TURN PROHIBITED

C 46 SIDEWALK CLOSED

WORK AREA

ADVANCED SIDEWALK CLOSURE



NO EXIT TAB POLY POST

ROAD CLOSED SIGN

BARRICADE

ROAD CLOSED BARRICADE

### NOTES:

- 1. ALL TRAFFIC SIGNAGE AND TEMPORARY TRAFFIC CONTROL TO CONFORM WITH THE LATEST REVISION OF THE CITY OF WINNIPEG MANUAL OF TEMPORARY TRAFFIC CONTROL ON CITY STREETS
  - CONTRACTOR SHALL MAINTAIN SAFE PEDESTRIAN ACCESS AND CROSSINGS. WHERE SIDEWALKS ARE LOCATED ON BOTH SIDES OF THE STREET, CONTRACTOR MUST MAINTAIN PEDESTRIAN ACCESS ON ONE SIDE AT ALL TIMES CONTRACTOR MUST SUBMIT A SITE ACCESSIBILITY PLAN.
- ROAD IS TO BE CLOSED IN BOTH DIRECTIONS FOR THE DURATION OF CONSTRUCTION.
- PARKING TO BE REMOVED AT TIME OF CONSTRUCTION.
- ALL TRAFFIC SIGNAGE ON THIS DRAWING IS IN REPRESENTATIVE LOCATION. FOR PROPER SPACING REFER TO THE MANUAL OF TEMPORARY TRAFFIC CONTROL.

FOR INFORMATION ONLY

TENDER NO. 4-2022



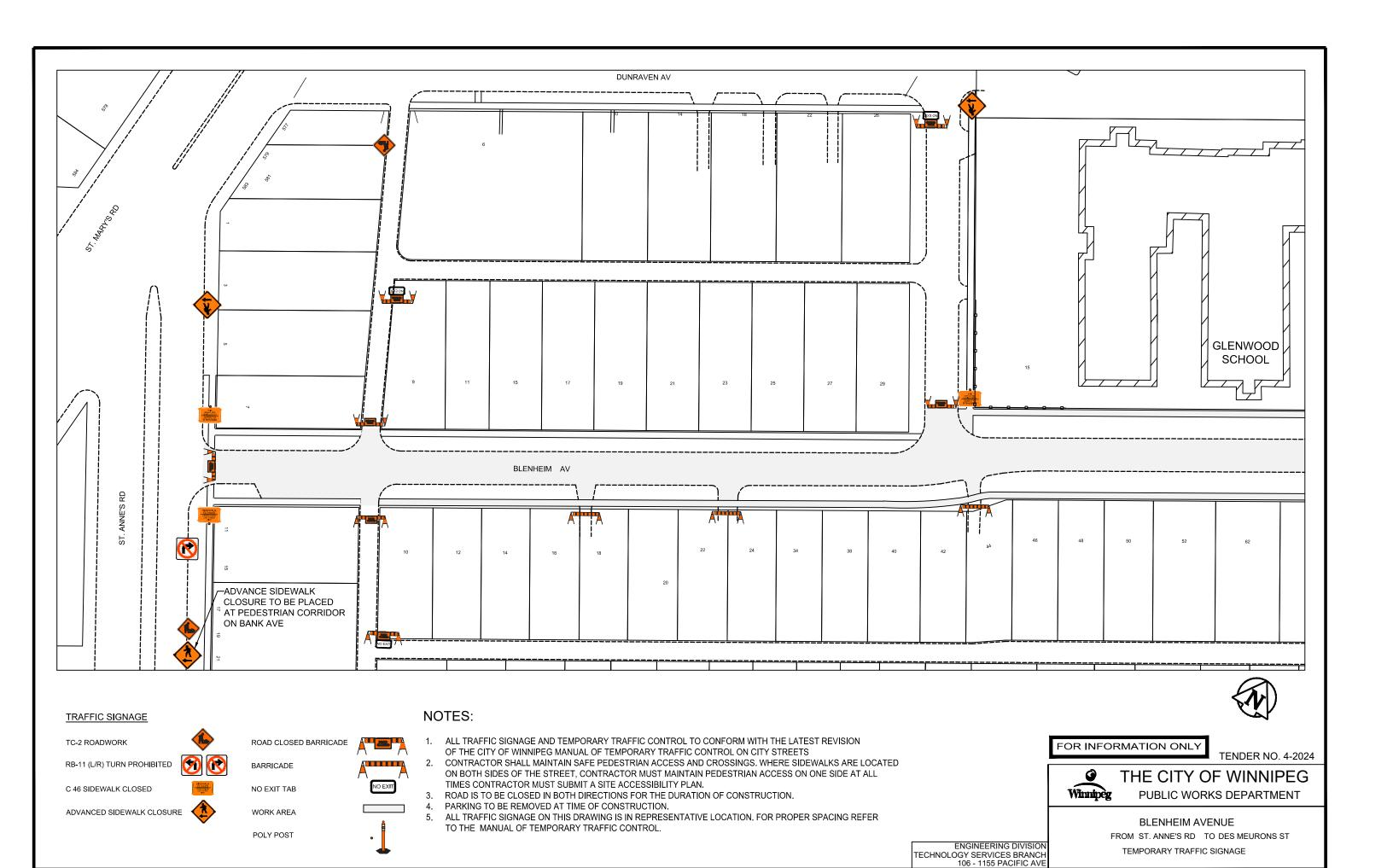
## THE CITY OF WINNIPEG

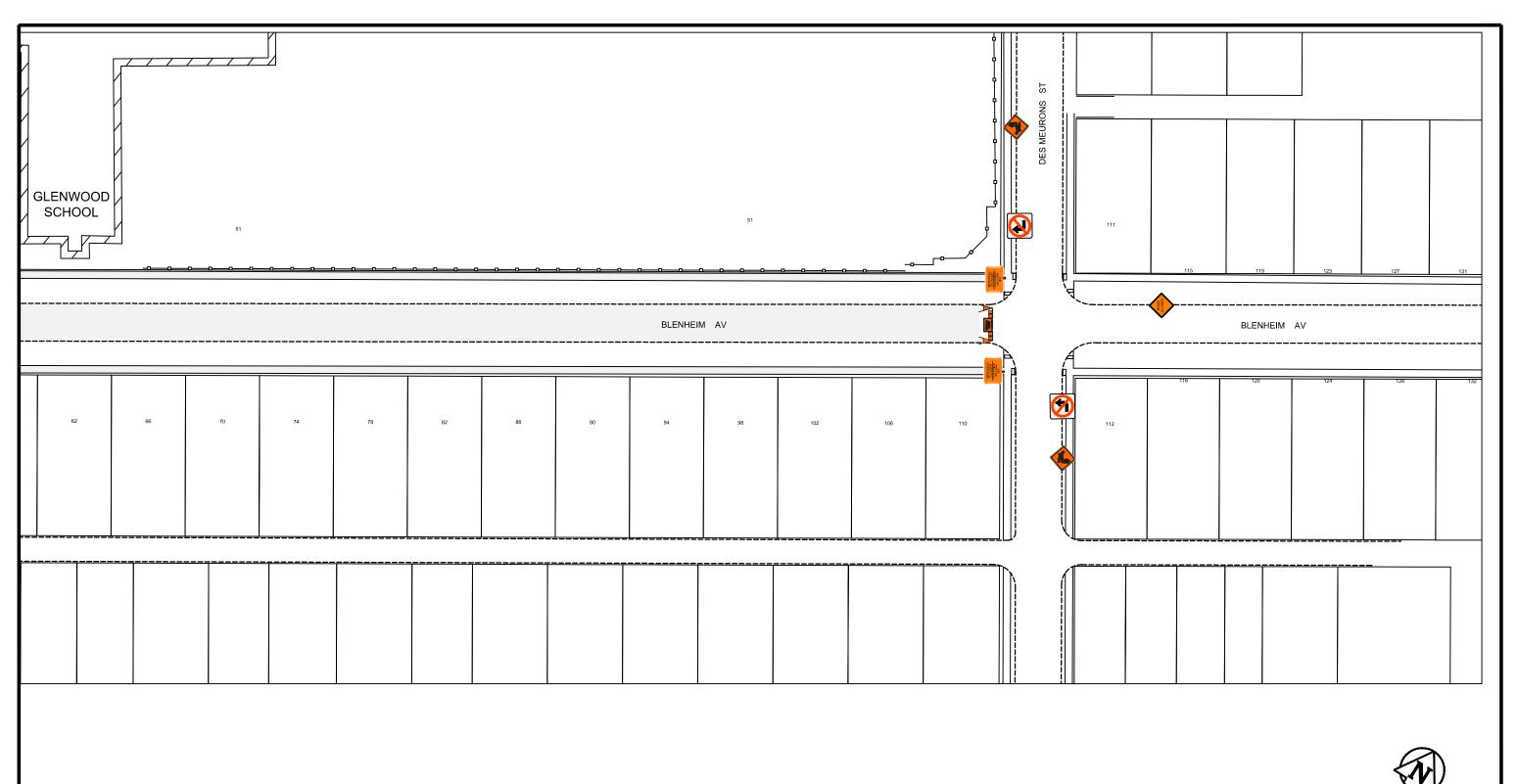
PUBLIC WORKS DEPARTMENT

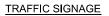
**OVERTON ST** FROM BLENHEIM AVE TO HARROWBY AVE TEMPORARY TRAFFIC SIGNAGE

ENGINEERING DIVISION TECHNOLOGY SERVICES BRANCH 106 - 1155 PACIFIC AVE









TC-2 ROADWORK

RB-11 (L/R) TURN PROHIBITED

C 46 SIDEWALK CLOSED

ADVANCED SIDEWALK CLOSURE



ROAD CLOSED BARRICADE

BARRICADE

NO EXIT TAB

WORK AREA

POLY POS



- ALL TRAFFIC SIGNAGE AND TEMPORARY TRAFFIC CONTROL TO CONFORM WITH THE LATEST REVISION
   OF THE CITY OF WINNIPEG MANUAL OF TEMPORARY TRAFFIC CONTROL ON CITY STREETS
- CONTRACTOR SHALL MAINTAIN SAFE PEDESTRIAN ACCESS AND CROSSINGS. WHERE SIDEWALKS ARE LOCATED
  ON BOTH SIDES OF THE STREET, CONTRACTOR MUST MAINTAIN PEDESTRIAN ACCESS ON ONE SIDE AT ALL
  TIMES CONTRACTOR MUST SUBMIT A SITE ACCESSIBILITY PLAN.
- 3. ROAD IS TO BE CLOSED IN BOTH DIRECTIONS FOR THE DURATION OF CONSTRUCTION.
- 4. PARKING TO BE REMOVED AT TIME OF CONSTRUCTION.
  5. ALL TRAFFIC SIGNAGE ON THIS DRAWING IS IN PERSONS.
- 5. ALL TRAFFIC SIGNAGE ON THIS DRAWING IS IN REPRESENTATIVE LOCATION. FOR PROPER SPACING REFER TO THE MANUAL OF TEMPORARY TRAFFIC CONTROL.

FOR INFORMATION ONLY

TENDER NO. 4-2024



# THE CITY OF WINNIPEG PUBLIC WORKS DEPARTMENT

BLENHEIM AVENUE

FROM ST. ANNE'S RD TO DES MEURONS ST TEMPORARY TRAFFIC SIGNAGE



**ENGINEERING DIVISION** 

TECHNOLOGY SERVICES BRANCH 106 - 1155 PACIFIC AVE