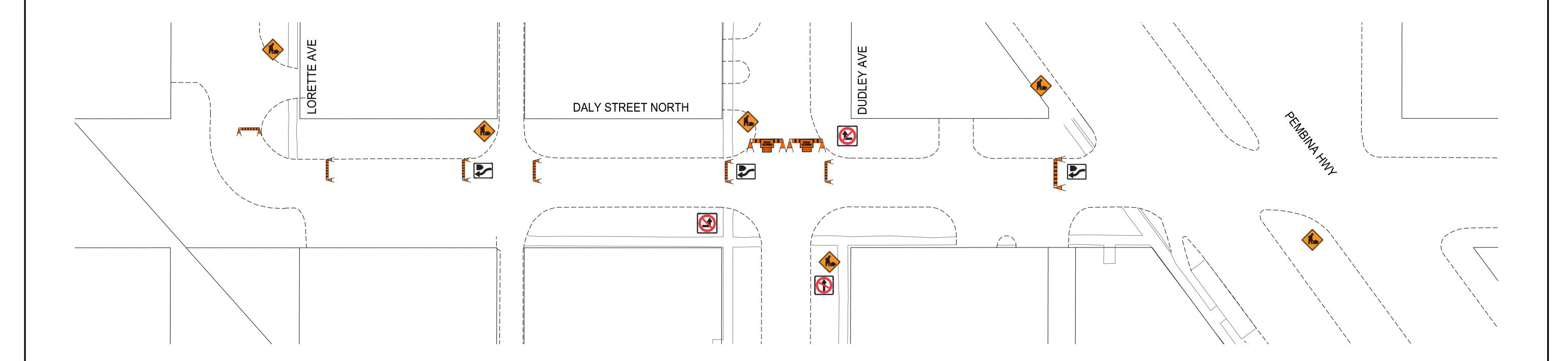


TRAFFIC MANAGEMENT PLAN

t. 204.477.6650 f. 204.474.2864





RB-51 PARKING PROHIBITED ROAD CLOSED BARRICADE **BARRICADE**

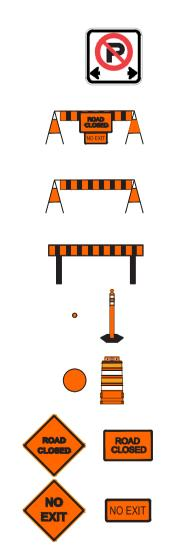
ATS BARRICADE

TRAFFIC BARREL

POLY POST

ROAD CLOSED

NO EXIT



RB-10 THROUGH TRAFFIC PROHIBITED

RB-11 (L/R) TURN PROHIBITED

RB-14R TURN RIGHT / RB-14L TURN LEFT

RB-15 TURNS PROHIBITED

RB-21 (L/R) ONE-WAY SIGN

RB-22 WRONG WAY SIGN

RB-23 (T) DO NOT ENTER

RB-25R KEEP RIGHT / RB-25L KEEP LEFT













TC-2 ROADWORK



FOR INFORMATION ONLY

METRIC

WHOLE NUMBERS INDICATE MILLIMETRES DECIMALIZED NUMBERS INDICATE METRES

ENGINEERS GEOSCIENTISTS MANITOBA Certificate of Authorization WSP Canada Inc. No. 5750

NOTES:

- 1. ALL TRAFFIC SIGNAGE AND TEMPORARY TRAFFIC CONTROL TO CONFORM WITH THE LATEST REVISION
- OF THE CITY OF WINNIPEG MANUAL OF TEMPORARY TRAFFIC CONTROL ON CITY STREETS

 2. CONTRACTOR SHALL MAINTAIN SAFE PEDESTRIAN ACCESS AND CROSSINGS. WHERE SIDEWALKS ARE LOCATED ON BOTH SIDES OF THE STREET, CONTRACTOR MUST MAINTAIN PEDESTRIAN ACCESS ON ONE SIDE AT ALL TIME.
- 3. CONSTRUCTION IS TO BE DONE LANE AT A TIME WITH TRAFFIC TO BE MAINTAINED IN BOTH DIRECTIONS. WHEN CONSTRUCTION IS COMPLETED IN FIRST LANE, TRAFFIC WILL BE MOVED TO THE COMPLETED LANE AND TRAFFIC CONTROL WILL BE MIRRORED.
- 4. PARKING TO BE REMOVED AT THE TIME OF CONSTRUCTION

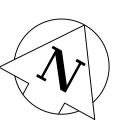


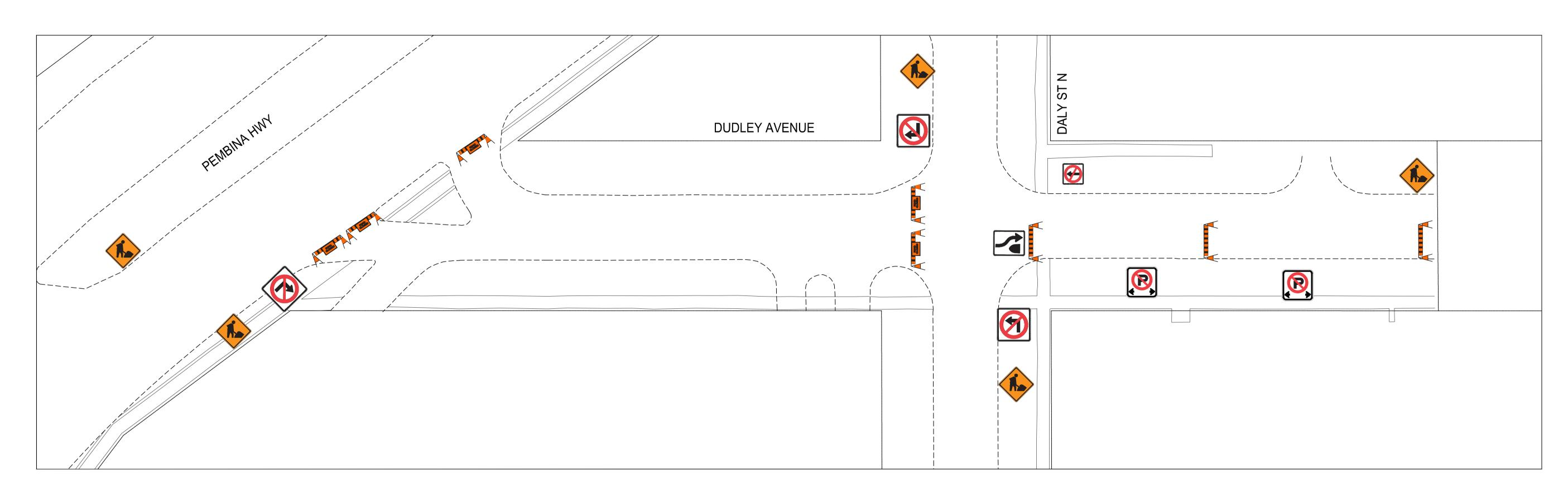
WSP Canada Inc. 1600 Buffalo Place Winnipeg, MB R3T 6B8 t. 204.477.6650 f. 204.474.2864 www.wsp.com

THE CITY OF WINNIPEG PUBLIC WORKS DEPARTMENT ENGINEERING SERVICES DIVISION

2024 LOCAL INDUSTRIAL STREET RENEWALS

DALY STREET





RB-51 PARKING PROHIBITED

ROAD CLOSED BARRICADE

BARRICADE

ATS BARRICADE

POLY POST

TRAFFIC BARREL

ROAD CLOSED

NO EXIT



RB-10 THROUGH TRAFFIC PROHIBITED

RB-11 (L/R) TURN PROHIBITED

RB-14R TURN RIGHT / RB-14L TURN LEFT

RB-15 TURNS PROHIBITED

RB-21 (L/R) ONE-WAY SIGN

RB-22 WRONG WAY SIGN

RB-23 (T) DO NOT ENTER

RB-25R KEEP RIGHT / RB-25L KEEP LEFT

NOTES:

1. ALL TRAFFIC SIGNAGE AND TEMPORARY TRAFFIC CONTROL TO CONFORM WITH THE LATEST REVISION

OF THE CITY OF WINNIPEG MANUAL OF TEMPORARY TRAFFIC CONTROL ON CITY STREETS

2. CONTRACTOR SHALL MAINTAIN SAFE PEDESTRIAN ACCESS AND CROSSINGS. WHERE SIDEWALKS ARE LOCATED ON BOTH SIDES OF THE STREET, CONTRACTOR MUST MAINTAIN PEDESTRIAN ACCESS ON ONE SIDE AT ALL TIME.

3. DUDLEY AVE FROM PEMBINA HWY TO DALY ST N WILL BE CLOSSED TO THROUGH TRAFFIC LOCAL ACCESS SHALL BE MAINTAINED WITH LIMITED ACCESS. CONSTRUCTION FROM DALY ST N TO END IS TO BE DONE LANE AT A TIME WITH TRAFFIC TO BE MAINTAINED IN THE BOTH DIRECTIONS. WHEN CONSTRUCTION IS COMPLETED IN FIRST LANE, TRAFFIC WILL BE MOVED TO THE COMPLETED LANE AND TRAFFIC CONTROL WILL BE MIRRORED.

4. PARKING TO BE REMOVED AT THE TIME OF CONSTRUCTION













1151)







METRIC

WHOLE NUMBERS INDICATE MILLIMETRES DECIMALIZED NUMBERS INDICATE METRES

ENGINEERS
GEOSCIENTISTS
MANITOBA Certificate of Authorization WSP Canada Inc. No. 5750



FOR INFORMATION ONLY

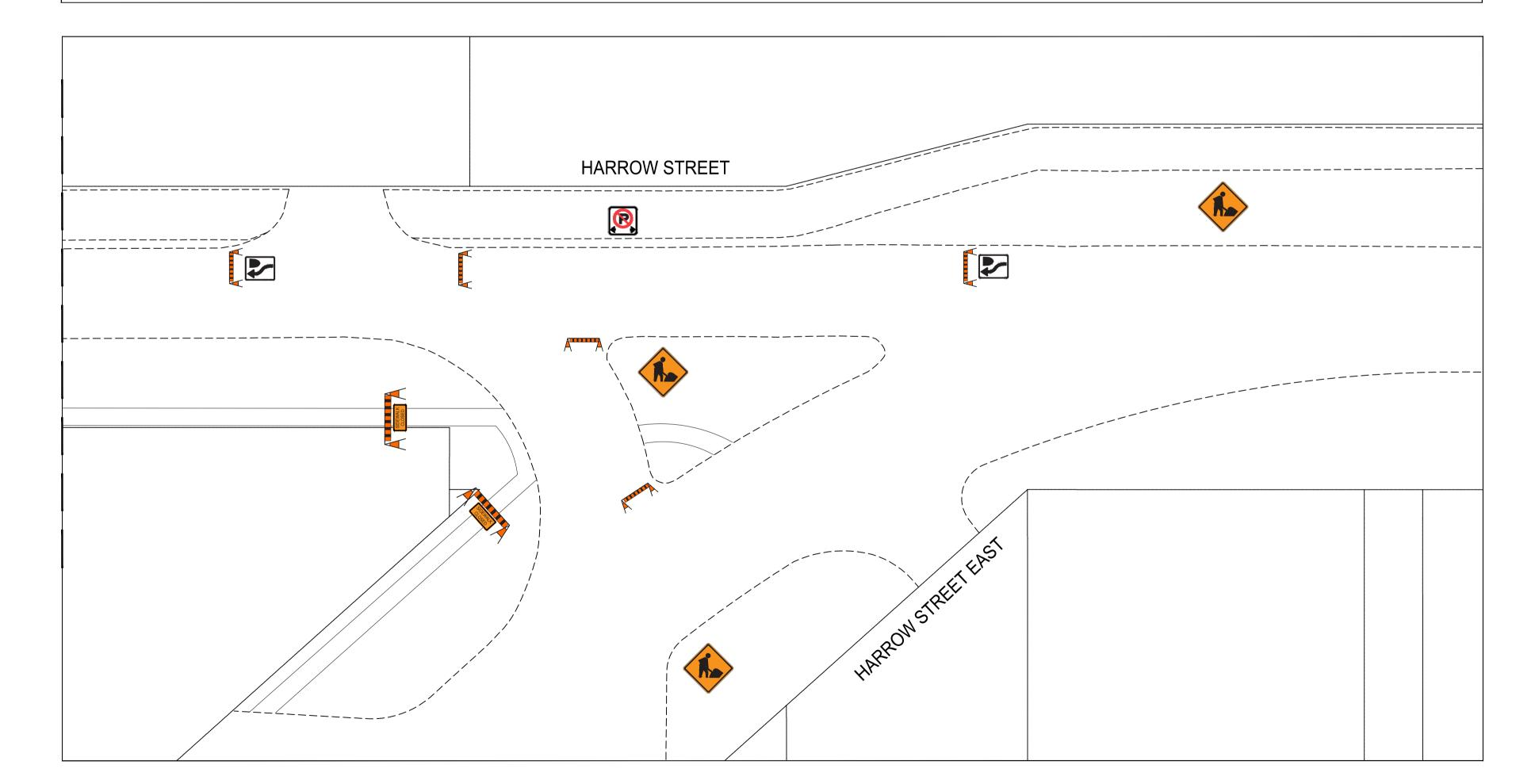
THE CITY OF WINNIPEG PUBLIC WORKS DEPARTMENT ENGINEERING SERVICES DIVISION

2024 LOCAL INDUSTRIAL STREET RENEWALS

DUDLEY AVENUE

TRAFFIC MANAGEMENT PLAN

WSP Canada Inc. 1600 Buffalo Place Winnipeg, MB R3T 6B8 t. 204.477.6650 f. 204.474.2864 www.wsp.com



METRIC WHOLE NUMBERS INDICATE MILLIMETRES DECIMALIZED NUMBERS INDICATE METRES

ENGINEERS GEOSCIENTISTS Certificate of Authorization WSP Canada Inc.

No. 5750

FOR INFORMATION ONLY

1. ALL TRAFFIC SIGNAGE AND TEMPORARY TRAFFIC CONTROL TO CONFORM WITH THE LATEST REVISION

OF THE CITY OF WINNIPEG MANUAL OF TEMPORARY TRAFFIC CONTROL ON CITY STREETS

2. CONTRACTOR SHALL MAINTAIN SAFE PEDESTRIAN ACCESS AND CROSSINGS. WHERE SIDEWALKS ARE
LOCATED ON BOTH SIDES OF THE STREET, CONTRACTOR MUST MAINTAIN PEDESTRIAN ACCESS ON ONE

3. CONSTRUCTION IS TO BE DONE LANE AT A TIME WITH TRAFFIC TO BE MAINTAINED IN BOTH DIRECTIONS FOR THE DURATION OF THE PROJECT. WHEN CONSTRUCTION IS COMPLETED IN FIRST LANE, TRAFFIC WILL BE MOVED TO THE COMPLETED LANE AND TRAFFIC CONTROL WILL BE MIRRORED. 4. PARKING TO BE REMOVED AT THE TIME OF CONSTRUCTION

TRAFFIC SIGNAGE

RB-25R KEEP RIGHT / RB-25L KEEP LEFT















TC-76 SIDEWALK CLOSED



BARRICADE

TC-2 ROADWORK



POLY POST



TC-17S YIELD TO ONCOMING TRAFFIC



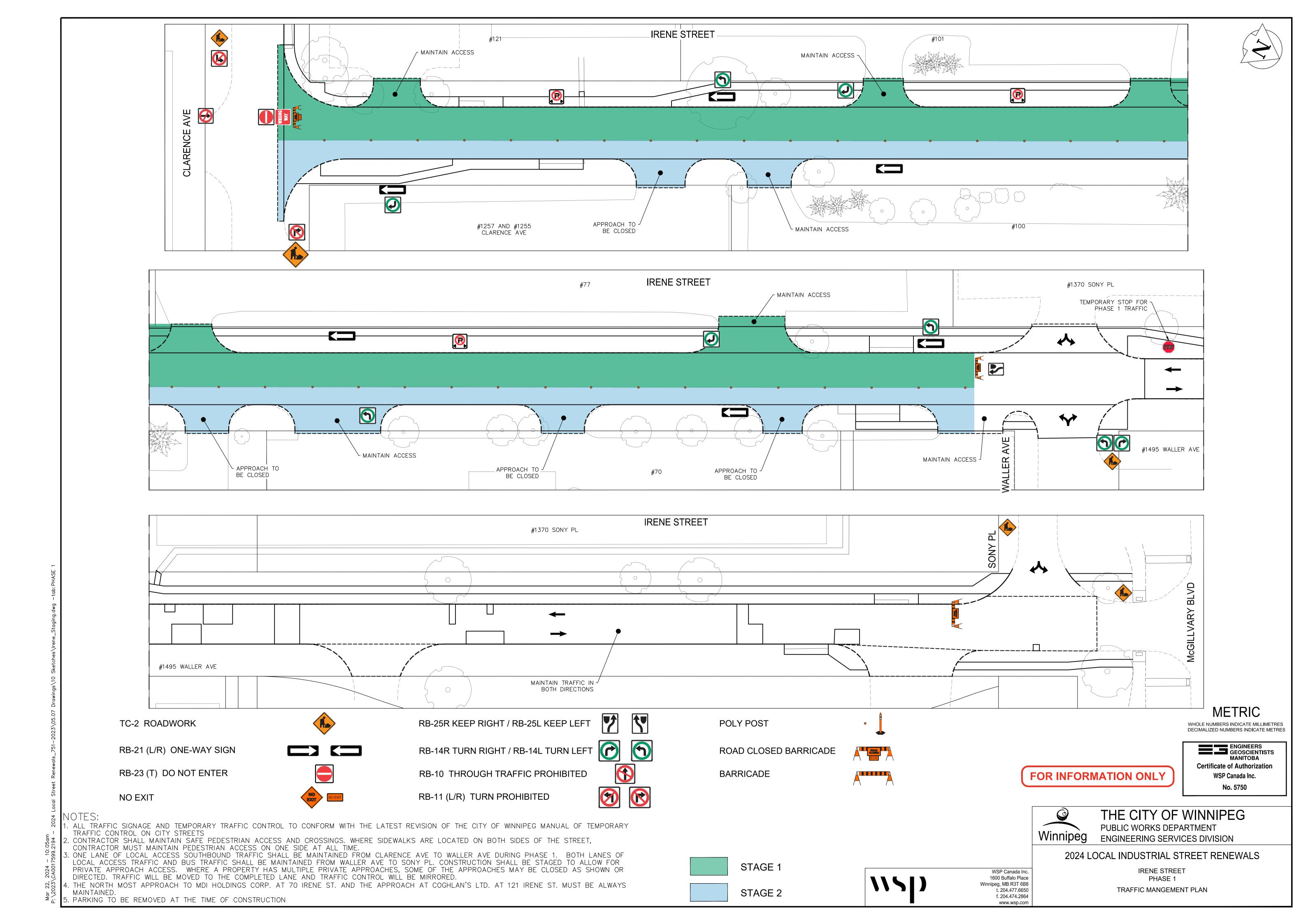
THE CITY OF WINNIPEG PUBLIC WORKS DEPARTMENT ENGINEERING SERVICES DIVISION

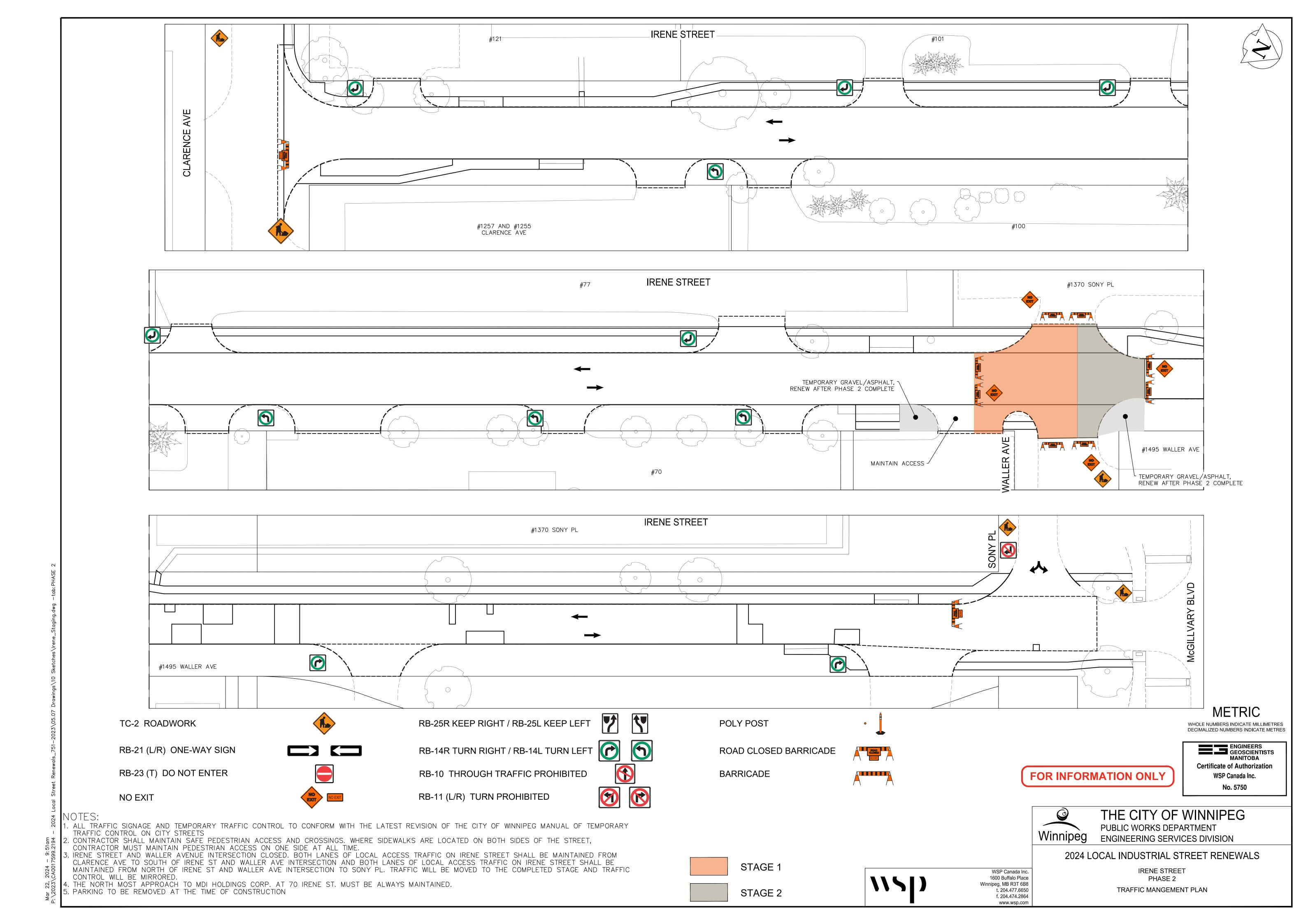
2024 LOCAL INDUSTRIAL STREET RENEWALS

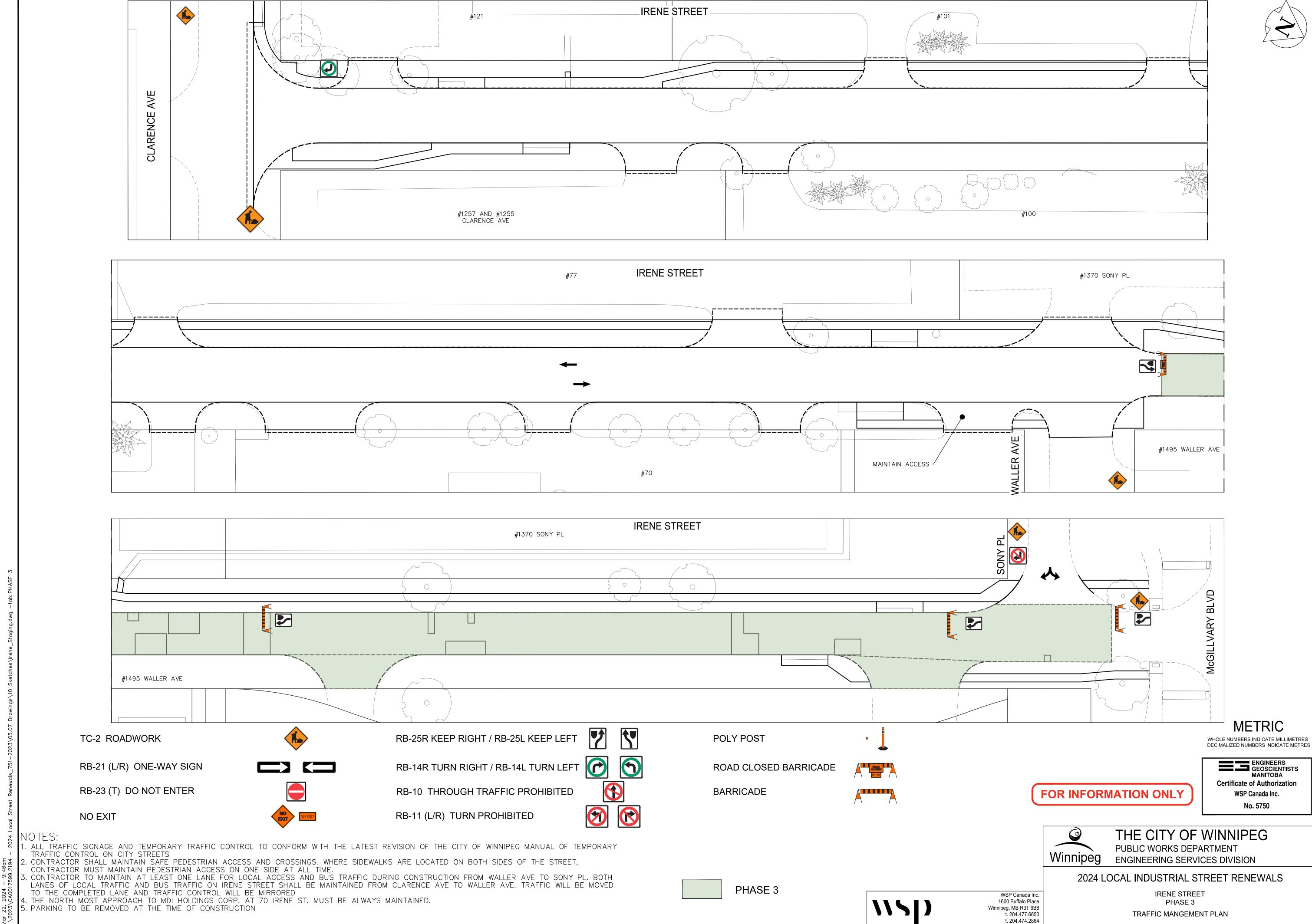
HARROW STREET

1151)

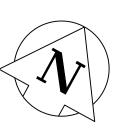
WSP Canada Inc. 1600 Buffalo Place Winnipeg, MB R3T 6B8 t. 204.477.6650 f. 204.474.2864

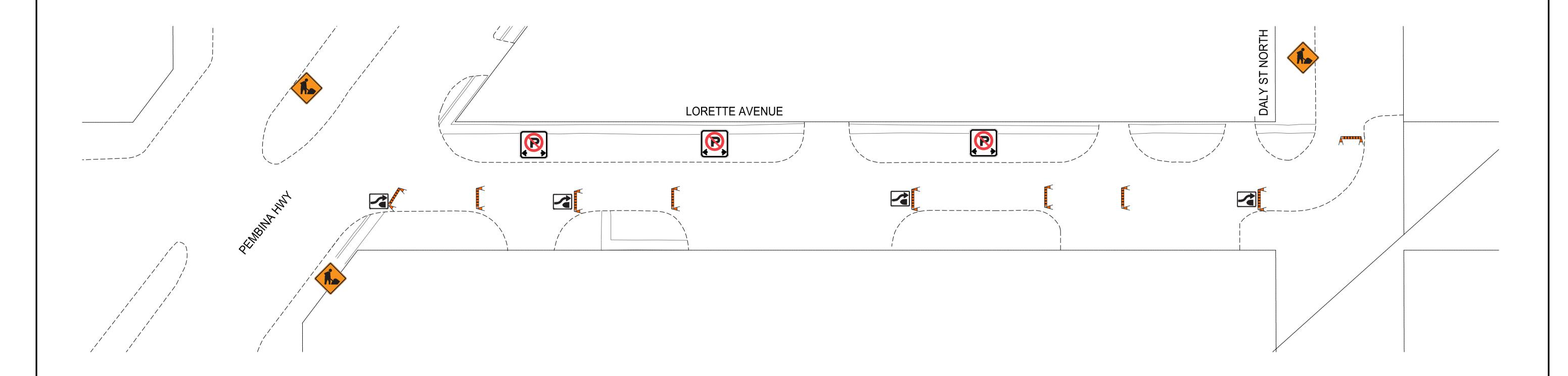






www.wsp.com





RB-51 PARKING PROHIBITED

ROAD CLOSED BARRICADE

BARRICADE

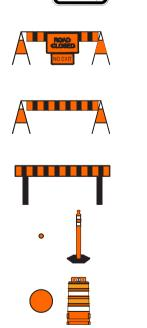
ATS BARRICADE

POLY POST

TRAFFIC BARREL

ROAD CLOSED

NO EXIT



RB-10 THROUGH TRAFFIC PROHIBITED

RB-11 (L/R) TURN PROHIBITED

RB-14R TURN RIGHT / RB-14L TURN LEFT

RB-15 TURNS PROHIBITED

RB-21 (L/R) ONE-WAY SIGN

RB-22 WRONG WAY SIGN

RB-23 (T) DO NOT ENTER

RB-25R KEEP RIGHT / RB-25L KEEP LEFT















TC-2 ROADWORK



FOR INFORMATION ONLY

METRIC

WHOLE NUMBERS INDICATE MILLIMETRES DECIMALIZED NUMBERS INDICATE METRES

ENGINEERS GEOSCIENTISTS MANITOBA Certificate of Authorization WSP Canada Inc. No. 5750

NOTES:

- 1. ALL TRAFFIC SIGNAGE AND TEMPORARY TRAFFIC CONTROL TO CONFORM WITH THE LATEST REVISION
- OF THE CITY OF WINNIPEG MANUAL OF TEMPORARY TRAFFIC CONTROL ON CITY STREETS

 2. CONTRACTOR SHALL MAINTAIN SAFE PEDESTRIAN ACCESS AND CROSSINGS. WHERE SIDEWALKS ARE LOCATED ON BOTH SIDES OF THE STREET, CONTRACTOR MUST MAINTAIN PEDESTRIAN ACCESS ON ONE SIDE AT ALL TIME.
- 3. CONSTRUCTION IS TO BE DONE LANE AT A TIME WITH TRAFFIC TO BE MAINTAINED IN BOTH DIRECTIONS. WHEN CONSTRUCTION IS COMPLETED IN FIRST LANE, TRAFFIC WILL BE MOVED TO THE COMPLETED LANE AND TRAFFIC CONTROL WILL BE MIRRORED.

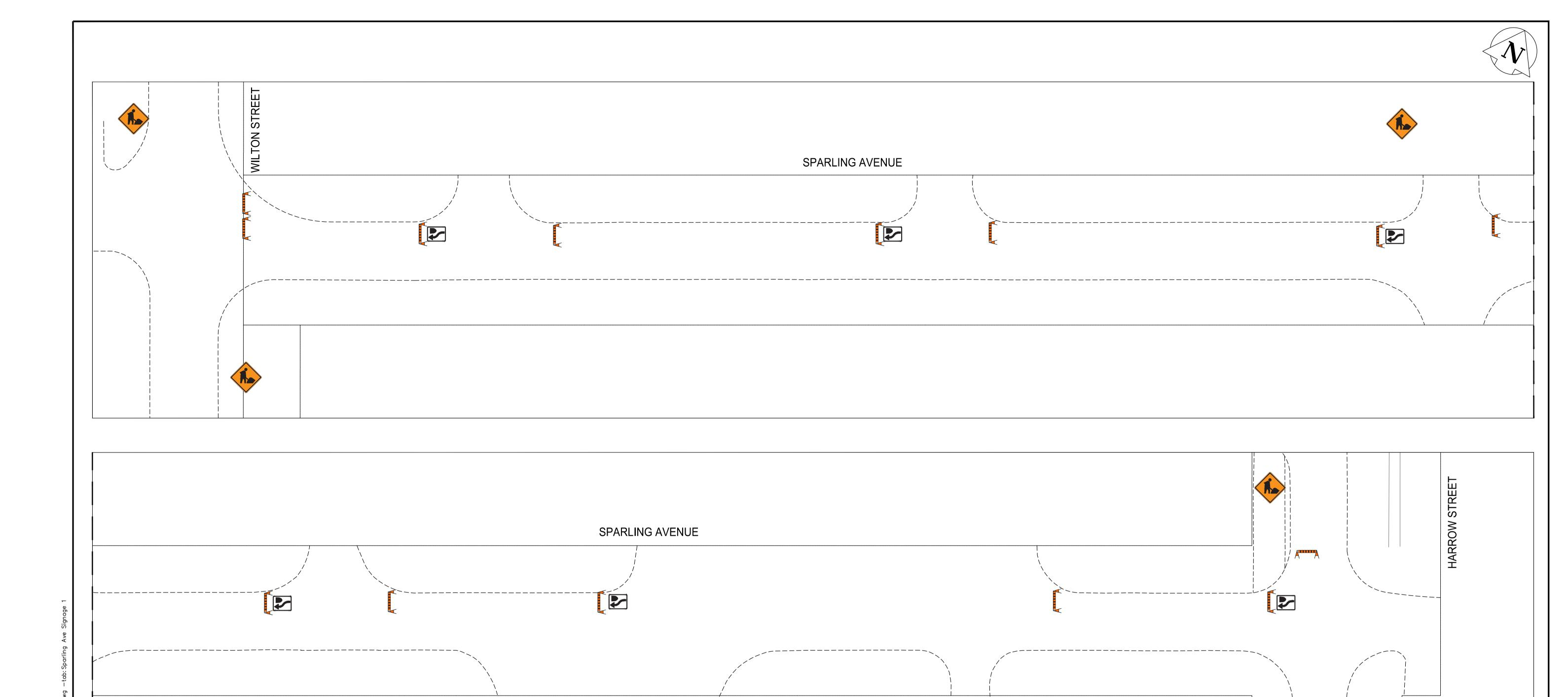
4. PARKING TO BE REMOVED AT THE TIME OF CONSTRUCTION



WSP Canada Inc. 1600 Buffalo Place Winnipeg, MB R3T 6B8 t. 204.477.6650 f. 204.474.2864 www.wsp.com



2024 LOCAL INDUSTRIAL STREET RENEWALS LORETTE AVENUE



RB-25R KEEP RIGHT / RB-25L KEEP LEFT





RB-51 PARKING PROHIBITED



TC-76 SIDEWALK CLOSED




TC-2 ROADWORK



ROAD CLOSED BARRICADE



BARRICADE



TC-17S YIELD TO ONCOMING TRAFFIC



1. ALL TRAFFIC SIGNAGE AND TEMPORARY TRAFFIC CONTROL TO CONFORM WITH THE LATEST REVISION OF THE CITY OF WINNIPEG MANUAL OF TEMPORARY TRAFFIC CONTROL ON CITY STREETS

2. CONTRACTOR SHALL MAINTAIN SAFE PEDESTRIAN ACCESS AND CROSSINGS. WHERE SIDEWALKS ARE LOCATED ON BOTH SIDES OF THE STREET, CONTRACTOR MUST MAINTAIN PEDESTRIAN ACCESS ON ONE SIDE AT ALL TIME.

3. CONSTRUCTION IS TO BE DONE LANE AT A TIME WITH TRAFFIC TO BE MAINTAINED IN BOTH DIRECTIONS FOR THE DURATION OF THE PROJECT. WHEN CONSTRUCTION IS COMPLETED IN FIRST LANE, TRAFFIC WILL BE MOVED TO THE COMPLETED LANE AND TRAFFIC CONTROL WILL BE MIRRORED. 4. PARKING TO BE REMOVED AT THE TIME OF CONSTRUCTION

1151)

WSP Canada Inc. 1600 Buffalo Place Winnipeg, MB R3T 6B8 t. 204.477.6650 f. 204.474.2864

WHOLE NUMBERS INDICATE MILLIMETRES DECIMALIZED NUMBERS INDICATE METRES

METRIC

ENGINEERS GEOSCIENTISTS

Certificate of Authorization

WSP Canada Inc.

MANITOBA

FOR INFORMATION ONLY





2024 LOCAL INDUSTRIAL STREET RENEWALS

SPARLING AVENUE