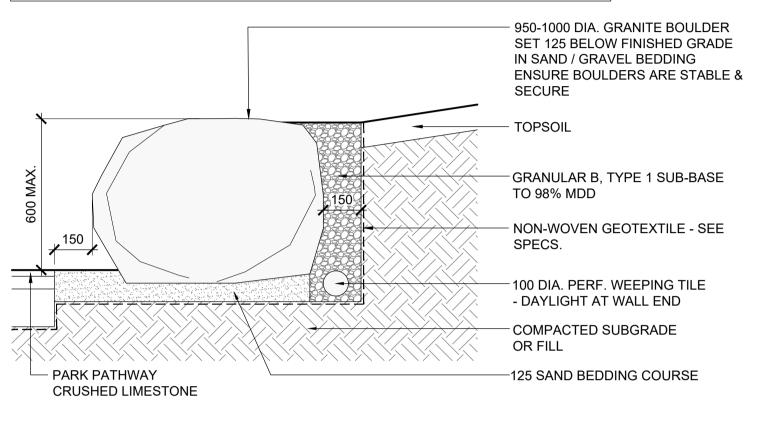
NOTES: 1. NESTLE BOULDER INTO SAND BEDDING. ENSURE BOULDER IS SET ON A STABLE

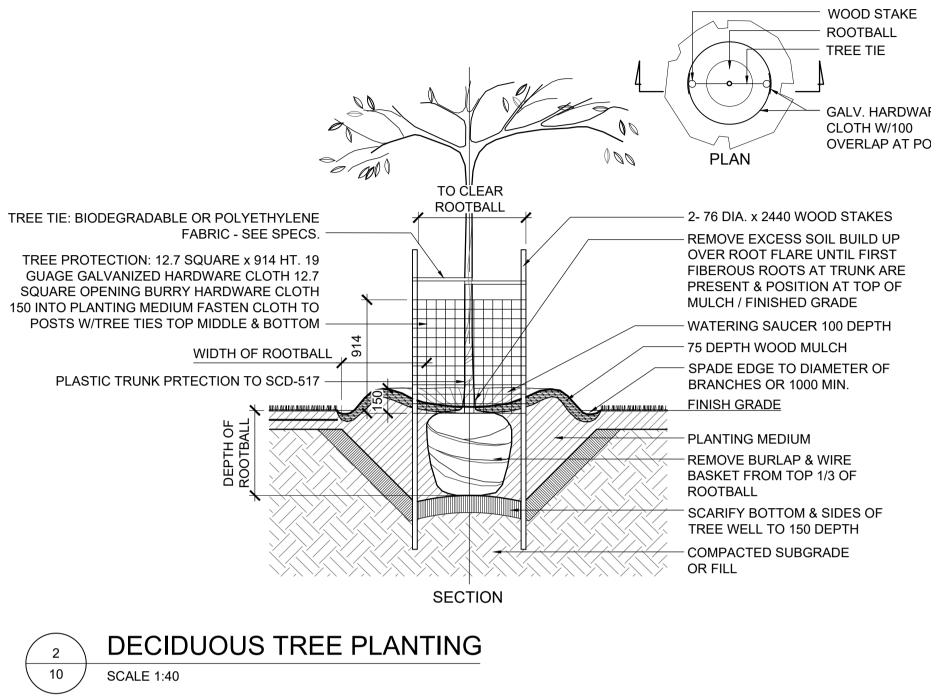
SIDE SO IT IS FIXED IN PLACE W/NO MOVEMENT. 2. VERIFY LAYOUT ON SITE W/CONTRACT ADMINISTRATOR PRIOR TO INSTALLATION.

3. PLACE BOULDERS SO THEY ABUT OR STACK ONTO EACH OTHER TIGHTLY & CONTINUOUSLY AS SHOWN ON THE DRAWINGS. GRIND OFF EDGES & PROJECTIONS AS REQUIRED TO ENSURE A TIGHT FIT W/NO MOVEMENT.

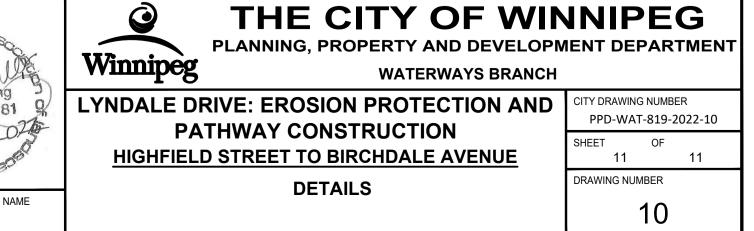




	GAS			MANHOLE			CONC SIDEWALK/MEDIAN	
	MTS HANDWELL/PEDESTAL			CATCH BASIN/CATCH PIT			ASPHALT PAVEMENT	
	HYDRO HANDWELL/CABINET			CURB INLET WITH BOX			PAVING STONE	
	CATV/FIBRE OPTIC		$\odot$	TREE	$\odot$		CABLE CONC. MAT	
	TRAFFIC SIGNALS/PIT		⊕ тн-	TEST HOLE	🔶 ТН-		RAMP CURB	
	LAND DRAINAGE SEWER			PROPERTY LINE			SOD	* * * * * * * * * * * * * * *
	SANITARY/COMBINED SEWER			SURVEY BAR			TOPSOIL	
	CB LEAD/SSP/DCP			FENCE			GRANULAR PATH	
	WATERMAIN			BOC/EDGE OF PAVEMENT			CONCRETE PAVEMENT	
	SUBDRAIN		33.000	ELEVATION			SALVAGED RIP RAP	$\mathcal{D}\mathcal{B}$
	DITCH			TRAFFIC SIGN			CRUSHED LIMESTONE	
EXISTING	LEGEND - PLAN	NEW	EXISTING	LEGEND - PLAN	NEW	EXISTING	LEGEND - PLAN	NEW



	LOCATION APPROVED UNDERGROUND STRUCTURES	BM ELEV				<b>HTFC</b>				PROFESSIONAL'S SEAL
$\sim$	SUPR. U/G STRUCTURES DATE COMMITTEE						PLAN	INING & DESIGN East Winnipeg, MB R3B 0R3 WEB htfc.mb.ca		STONE XX AMAN
	NOTE: LOCATION OF UNDERGROUND STRUCTURES AS SHOWN ARE BASED ON THE BEST					DESIGNED BY	JH	CHECKED BY	JH	Member No. 8
	INFORMATION AVAILABLE BUT NO GUARANTEE IS GIVEN THAT ALL EXISTING UTILITIES ARE SHOWN OR THAT THE GIVEN LOCATIONS ARE EXACT. CONFIRMATION OF EXISTENCE AND EXACT LOCATION OF ALL					DRAWN BY	SW	APPROVED BY	GM	BNOV.412
Q						HOR SCALE	AS NOTED	RELEASED FOR CONSTRUCTION		CONSULTANT FILE N
	INDIVIDUAL UTILITIES BEFORE PROCEEDING WITH CONSTRUCTION.		ISSUED FOR TENDER REVISIONS	22/11/04 YY/MM/DD	JH BY	DATE				



TENDER No. 815-2022