Template Version: eC2022 03 23 - Const Road Works

APPENDIX 'A' - GEOTECHNICAL REPORT

PAVEMENT CORES FOR:

Buler Street from Gilbert Avenue to Manitoba Avenue – Concrete Rehabilitation Manitoba Avenue from Chudley Street to Keewatin Street – Concrete Rehabilitation Pacific Avenue from Sherbrook Street to Tecumseh Street – Asphalt Rehabilitation Tecumseh Street from Pacific Avenue to Alexander Avenue – Concrete Rehabilitation

The geotechnical report is provided to aid in the Contractor's evaluation of the existing pavement structure and/or soil conditions. The information presented is considered accurate at the locations shown on the Drawings and at the time of drilling. However, variations in pavement structure and/or soil conditions may exist between test holes and fluctuations in groundwater levels can be expected seasonally and may occur as a result of construction activities. The nature and extent of variations may not become evident until construction commences.



420 Turenne Street, Winnipeg, Manitoba R2J 3W8 Phone: (204) 233-1694 Fax: (204) 235-1579 E-mail: engtech@mymts.net www.eng-tech.ca

File No.: 21-037-02

"Engineering and Testing Solutions That Work for You"

November 30, 2021

City of Winnipeg
Engineering Public Works
106 - 1155 Pacific Avenue
Winnipeg, Manitoba
R3E 3P1

ATTENTION: Richard Weibel, C.E.T.

RE: Contract 2 – 2022 Local Street Renewal Program 22-R-01C

Introduction

ENG-TECH Consulting Limited (ENG-TECH) was retained by the City of Winnipeg to complete a pavement coring program for future rehabilitation projects along sections of multiple local streets in Winnipeg, Manitoba.

Scope of Work

The scope of work for the project entailed recovering a total of eight (8) cores through the existing pavement structure, documenting findings in accordance with Site Investigation Requirements for Public Works Street Projects and providing a report outlining the work conducted, including photographs and pavement core summary tables showing the pavement core thicknesses and locations using UTM coordinates.

The sections of road from which cores were recovered were as follows:

- Buller Street (Gilbert Avenue to Manitoba Avenue) two cores
- Manitoba Avenue (Chudley Street to Keewatin Street) three cores
- Pacific Avenue (Sherbrook Street to Tecumseh Street) three cores
- Tecumseh Street (Pacific Avenue to Alexander Avenue) one core

Field Program

ENG-TECH conducted the coring program on the local streets on November 17, 2021 across the site locations previously stated. The cores were obtained by ENG-TECH at locations determined by the City of Winnipeg using a 150 mm diameter diamond end core barrel. ENG-TECH repaired the core apertures with a City of Winnipeg approved material (horizontal repair mortar) that has been accepted on previous street renewal projects.

Laboratory Program

ENG-TECH measured core thicknesses and photographed the pavement structure. The core thicknesses, pavement structure and UTM coordinates are outlined in Tables 1 to 4 below. Photographs of each core are shown in the attached Photographs 1 to 8.

Closure

ENG-TECH trusts this is all the information required. If you have any questions, please contact the undersigned.

Sincerely,

ENG-TECH Consulting Limited

Darci Babisky, C.E.T.

Operations Manager - Laboratory

Enclosures: Table 1 – Summary of Pavement Structure –Buller Street (Gilbert Avenue and Manitoba Avenue)

Table 2 – Summary of Pavement Structure - Manitoba Avenue (Chudley Street to Keewatin Street)
Table 3 – Summary of Pavement Structure - Pacific Avenue (Sherbrook Street to Tecumseh Street)
Table 4 – Summary of Pavement Structure - Tecumseh Street (Pacific Avenue to Alexander Avenue)

Photographs of Cores (8 cores) (8 pages)

Email: rweibel@winnipeg.ca



City of Winnipeg Contract 2 – 2022 Local Street Renewal Program 22-R-01C

		Buller	Table 1 - Summ Street between	- Summary of Pavement Core Structure between Gilbert Avenue and Manitoba Av	Table 1 - Summary of Pavement Core Structure Buller Street between Gilbert Avenue and Manitoba Avenue	10	
ON Gro	Pataollo Catao	Direction	Test Hole Location	Location		Pavement Surface	
001	Date Collected	Laile Dilection	UTM (N)	14U (E)	Туре	Core Diameter (mm)	Thickness (mm)
20	Nowahor 17 2021	044	6623667	630004	Asphalt	150	0
2	NOVELLIDEL 17, 2021	Southboahla	2007500	180000	Concrete	150	156
0	2000 Th 2000	7	6533669	620042	Asphalt	150	0
707	NOVELLIDEL 17, 2021	Notinipodilia	0007500	020042	Concrete	150	155

		Manitob	Table 2 - Summoa Avenue between	ile 2 - Summary of Pavement Core Structure venue between Chudley Street and Keewatir	Table 2 - Summary of Pavement Core Structure Manitoba Avenue between Chudley Street and Keewatin Street	eet	
oly cro	potoclico oteo	acitocai C cac	Test Hole	Test Hole Location		Pavement Surface	
000	Date Collected	Laile Dilection	(N) MTU	14U (E)	Туре	Core Diameter (mm)	Thickness (mm)
200	No. 17 2021		6533630	802029	Asphalt	150	56
3	Novellibel 17, 2021	Eastboalla	22220	053130	Concrete	150	195
20	1000 V 2004	Daniel (1970)	6500604	90900	Asphalt	150	09
7 2	Noverliber 17, 2021	vvestboulid	2222004	000670	Concrete	150	178
7	1000 Thursday	Daniel 400/07	6620200	620604	Asphalt	150	63
S C	Novellibel 17, 2021	Vestboalla	2222120	180870	Concrete	150	181


			Table 3 - Summ	Table 3 - Summary of Pavement Core Structure	t Core Structure		
		Pacific /	Avenue between	Sherbrook Street	Pacific Avenue between Sherbrook Street and Tecumseh Street	reet	
oro ON	Data Collected	I ane Direction	Test Hole	Test Hole Location		Pavement Surface	
000	במוכ בסווכבובת	רמום	UTM (N)	14U (E)	Type	Core Diameter (mm)	Thickness (mm)
2000	Monthey 47 2024		663088	632620	Asphalt	150	209
500	Novellibel 17, 2021	Eastboaria	2228000	026260	Concrete	150	06
DC 73	No. 10 20 20 20 20 20 20 20 20 20 20 20 20 20		5630007	632220	Asphalt	150	204
2/04	Novellibel 17, 2021	Eastboulld	7000000	62773	Concrete	150	0
٥٥٥	November 17, 2021	VA/cotton/V	5530067	633174	Asphalt	150	277
3	Novellibel 17, 2021	Mestagania	1600666	032174	Concrete	150	0

		ŀ	Table 4 - Summ	Table 4 - Summary of Pavement Core Structure	t Core Structure		
		lecumse	eh Street betwee	in Pacific Avenue	l ecumsen Street between Pacific Avenue and Alexander Avenue	une	
	potoollo O oto O	l and Direction	Test Hole Location	Location		Pavement Surface	
COIG NO.	Date Collected	Laile Dilection	UTM (N)	14U (E)	Type	Core Diameter (mm)	Thickness (mm)
0	7000	1 1 2 1 1 1 1 1	00700	2000	Asphalt	150	0
- - - - -	November 17, 2021	Northbound	2277866	1800870	Concrete	150	153

Notes:

- Core No.'s PC4 and PC9 contained reinforcing steel bars.
 Core No. PC6 was composed largely of asphalt cement with little to no visible aggregate below 75mm depth. Refer to photograph 6
 Core No. PC7 contained a layer of asphalt cement with no visible aggregate near the bottom of the core. Refer to photograph 7 . બં છ

Photograph 1: Specimens from Buller Avenue








Photograph 2: Specimens from Buller Avenue








Photograph 3: Specimens from Manitoba Avenue








Photograph 4: Specimens from Manitoba Avenue









Photograph 5: Specimens from Manitoba Avenue









Photograph 6: Specimens from Pacific Avenue









Photograph 7: Specimens from Pacific Avenue








Photograph 8: Specimens from Pacific Avenue







Photograph 9: Specimens from Pacific Avenue





