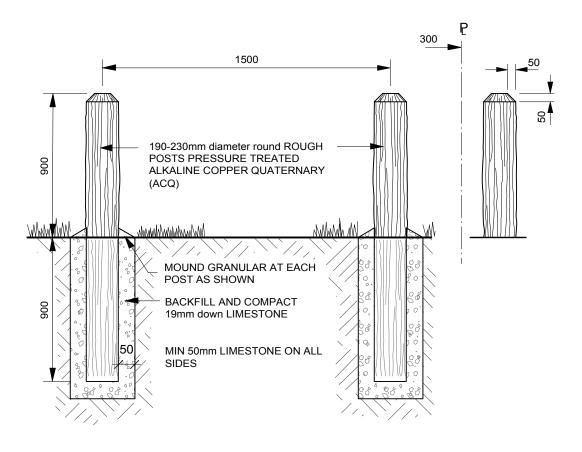
**POST BOLLARD** 

Drawing No:

**SCD-105B** 



#### **NOTE:**

- ALL POSTS THOROUGHLY TAMPED AND GRANULAR MOUNDED AT EACH POST FOR FUTURE SETTLING AND DRAINAGE AWAY FROM POST. SURPLUS EARTH TO BE LEGALLY DISPOSED OF.
- FENCE POSTS ARE TO FOLLOW THE NATURAL CONTOUR OF THE LAND EXCEPT FOR SMALL UNDULATIONS WHICH WOULD TEND TO REDUCE THE AESTHETIC APPEARANCE OF THE FINISHED PROJECT.

DIMENSIONS SHOWN ARE IN MILLIMETRES UNLESS OTHERWISE SPECIFIED

REVISION: 3

DATE: July 12, 2013

SCALE: N.T.S. DRAWN BY: SP

The City of Winnipeg Planning, Property and Development Department Planning and Land Use Division Unit 15 - 30 Fort Street, Winnipeg, MB, R3C 4X5

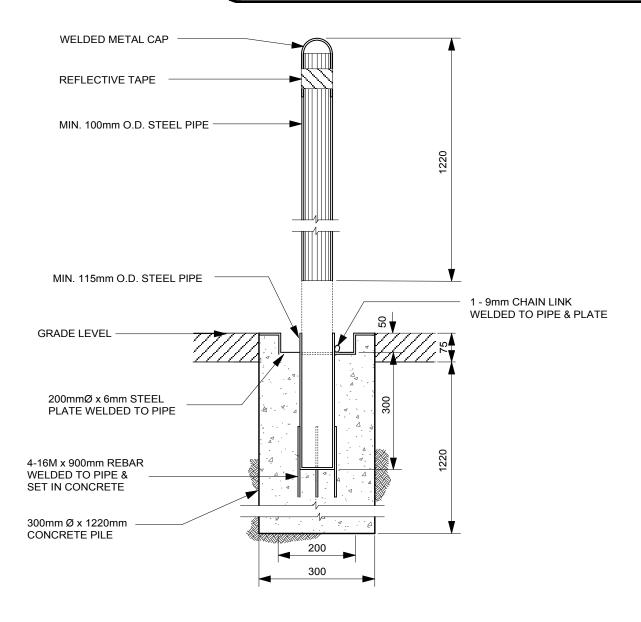


**BOLLARD** 

REMOVABLE STEEL

Drawing No:

**SCD-105C** 



### **REMOVABLE STEEL BOLLARD**

NOTE:

PRIMED WITH RUSTOLEUM No. 769. PAINT WITH SAPOLIN BLACK WROUGHT FINISH ALL DIMENSIONS IN MILLIMETRES

DIMENSIONS SHOWN ARE IN MILLIMETRES UNLESS OTHERWISE SPECIFIED

REVISION: 2

DATE: December 20, 2012

SCALE: N.T.S DRAWN BY: SP The City of Winnipeg

Planning, Property and Development Department

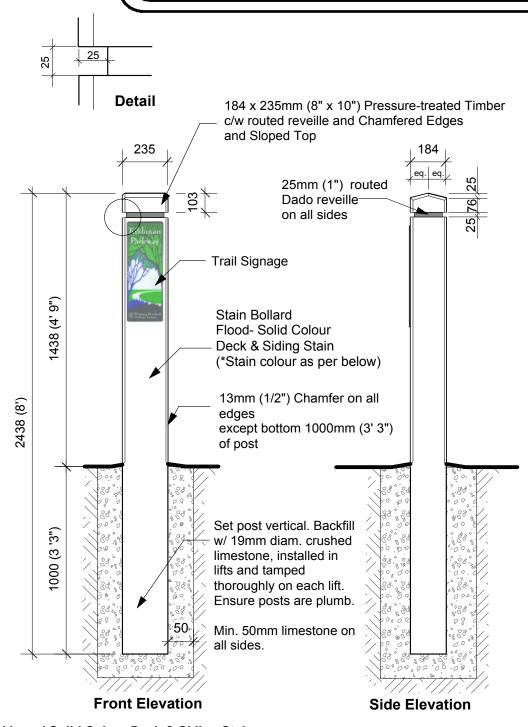
Planning and Land Use Division



TRAIL BOLLARD

Drawing No:

**SCD-105D** 



\*Stain: Flood brand Solid Colour Deck & Siding Stain

Parkway Bollard: Colour No. 303 Slate Blue.

Community Trail Bollard: Colour No. 428 Pebblestone Clay

DIMENSIONS SHOWN ARE IN MILLIMETRES UNLESS OTHERWISE SPECIFIED

**REVISION:** 

December 20, 2012 DATE:

N.T.S SCALE:

DRAWN BY:

The City of Winnipeg

Planning, Property and Development Department

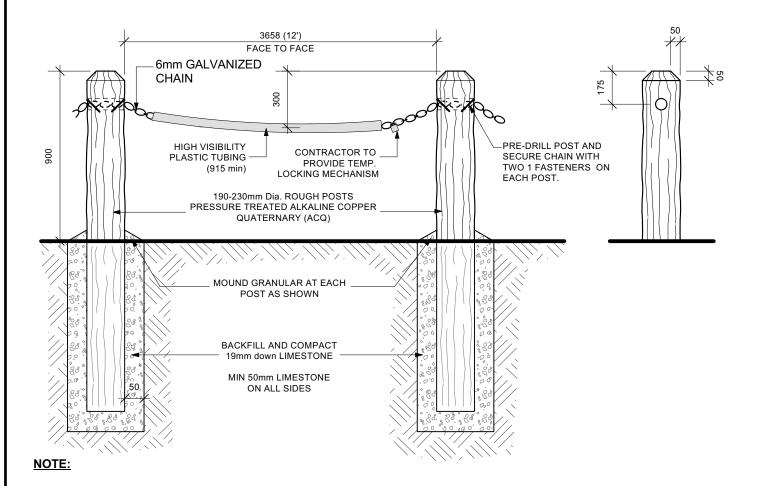
Planning and Land Use Division



POST AND CHAIN FENCING FOR VEHICLE ACCESS

Drawing No:

**SCD-105G** 



- SECURE CHAIN TO EACH POST WITH TWO ONLY 90mm GALV. NAILS TO PREVENT CHAIN SLIPPING. DRAPE CHAIN AS INDICATED.
- ALL POSTS THOROUGHLY TAMPED AND GRANULAR MOUNDED AT EACH POST FOR FUTURE SETTLING AND DRAINAGE AWAY FROM POST. SURPLUS EARTH TO BE LEGALLY DISPOSED OF.
- FENCE POSTS ARE TO FOLLOW THE NATURAL CONTOUR OF THE LAND EXCEPT FOR SMALL UNDULATIONS WHICH WOULD TEND TO REDUCE THE AESTHETIC APPEARANCE OF THE FINISHED PRODUCT.

DIMENSIONS SHOWN ARE IN MILLIMETRES UNLESS OTHERWISE SPECIFIED

REVISION: 2

DATE: Jan. 14/21 SCALE: N.T.S. DRAWN BY: NS/LL The City of Winnipeg
Planning, Property and Development Department
Planning and Land Use Division
Unit 15 - 30 Fort Street, Winnipeg, MB, R3C 4X5



**MATERIALS** 

COMPOSITE SLATS:

- 89mm x 89mm COMPOSITE BOARDS
- CEDAR TONE FINISH

**METAL OPTIONS:** 

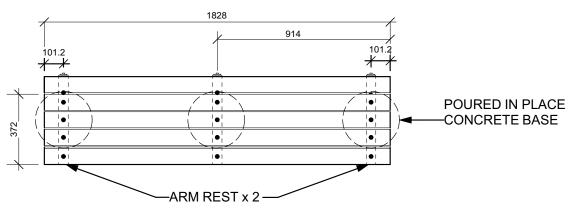
- GALVANIZED - Product # 52501085GLV

Drawing Title:

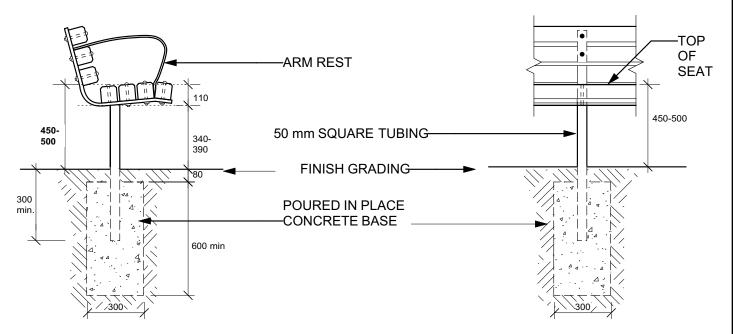
TACHE BENCH COMPOSITE WITH ARMS

Drawing No:

**SCD-121A** 



## **PLAN VIEW**



## **SIDE ELEVATION**

**FRONT ELEVATION** 

DIMENSIONS SHOWN ARE IN MILLIMETRES UNLESS OTHERWISE SPECIFIED

REVISION: 3

DATE: August 06, 2020

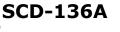
SCALE: NTS DRAWN BY: GZ The City of Winnipeg

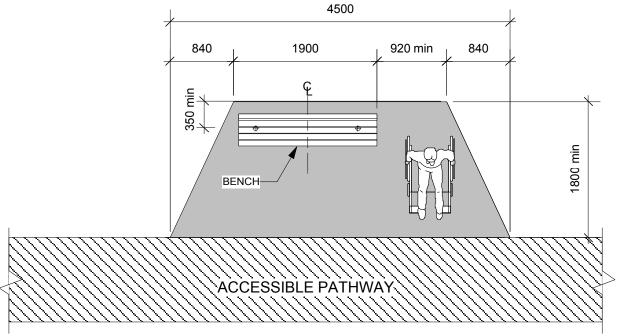
Planning, Property and Development Department Planning and Land Use Division



Drawing No:

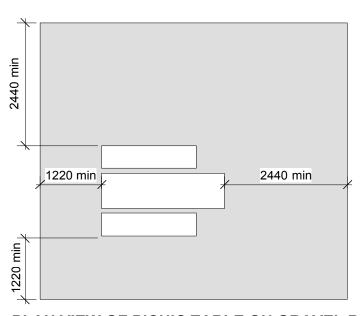
# ACCESSIBLE BENCH NODE & PICNIC TABLE LAYOUT





## **ACCESSIBLE BENCH NODE DETAIL**

NTS



ACCESSIBLE PICNIC TABLE MUST BE ADJACENT TO AN ACCESSIBLE PATHWAY

### PLAN VIEW OF PICNIC TABLE ON GRAVEL BASE

NTS

DIMENSIONS SHOWN ARE IN MILLIMETRES UNLESS OTHERWISE SPECIFIED

REVISION: 2

DATE: December 20, 2012

SCALE: NTS DRAWN BY: SP

The City of Winnipeg

Planning, Property and Development Department

Planning and Land Use Division

