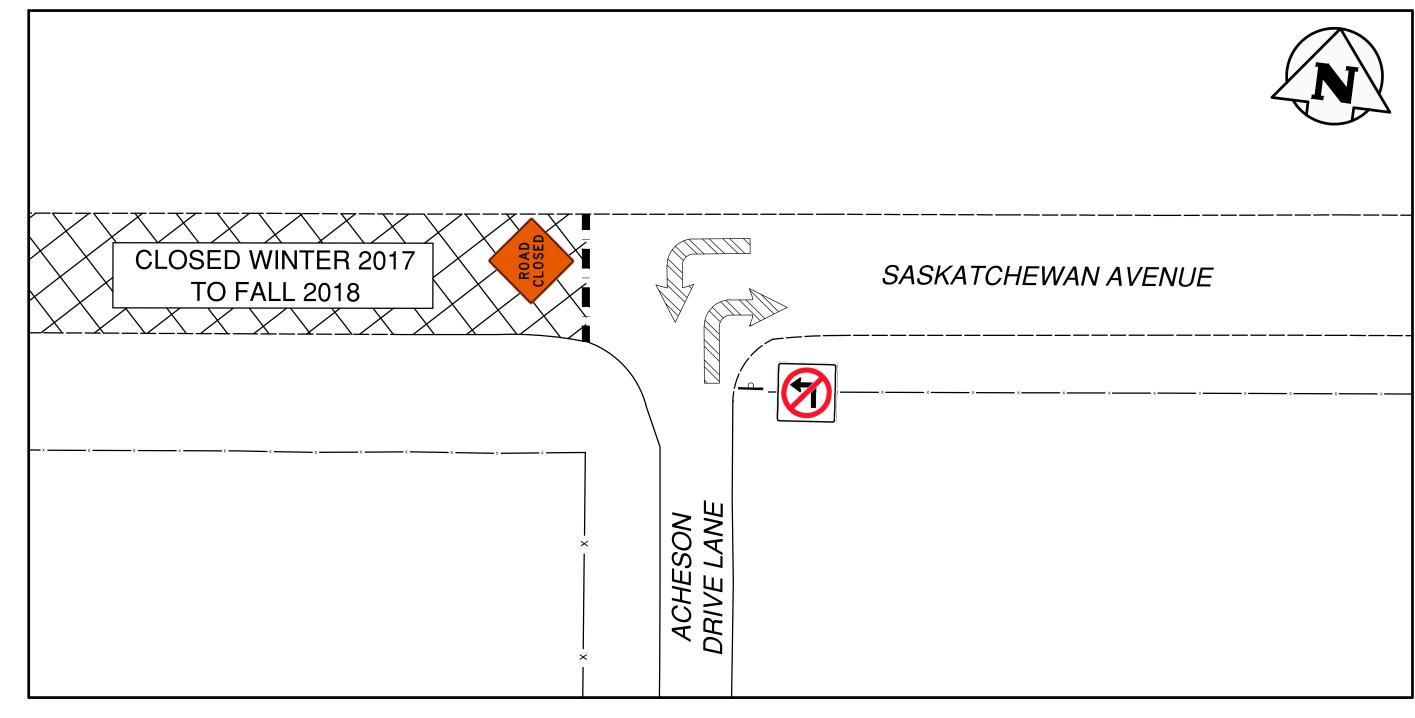
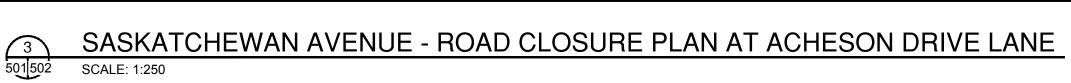
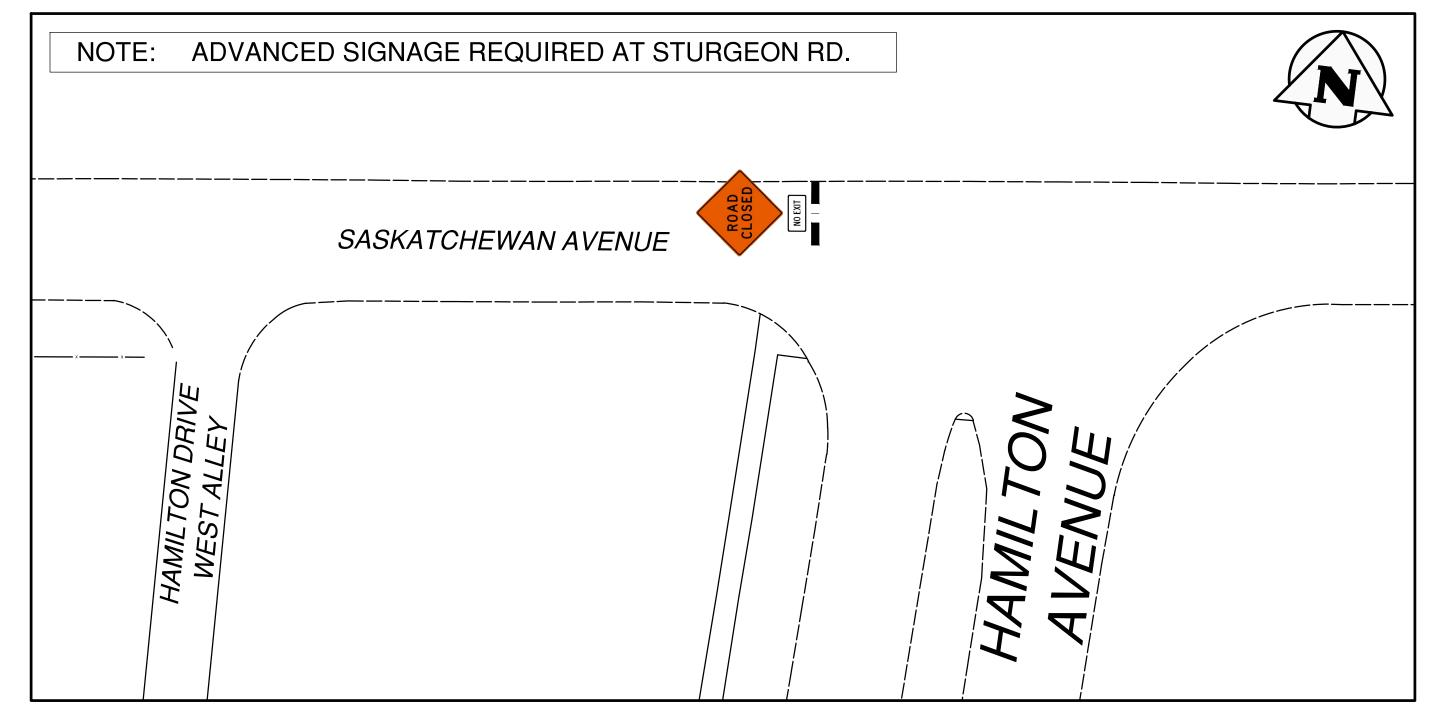


SASKATCHEWAN AVENUE - ROAD CLOSURE PLAN AT CAVALIER DRIVE

STURGEON CREEK PATHWAY CLOSURE








SASKATCHEWAN AVENUE - SIGNAGE PLAN AT HAMILTON AVENUE SCALE: 1:250

ALLOWABLE TRAFFIC MOVEMENTS LEGEND: (PUBLIC) BARRICADES CHANNELIZATION BARRELS DELINEATORS (TALL CONES)

B.M. CITY OF WINNIPEG 40-42 ELEV. 238.985m				TŁ TE	STINCE OF MANIFO		
						D.R. ALEXANDER	
				DESIGNED DRA	CHECKED AF	ORIGINAL SIGNED	
				DRAWN BY MT	APPROVED EFS	41334 A	
				HOR. SCALE:	ACCEPTED BY DATE	01100	
0	ISSUED FOR TENDER	17.10.04	DRA	AS SHOWN VERTICAL:	ORIGINAL DRAWING 17.10.04 SIGNED BY: D. MUHURDAREVIC, P.ENG	CONSULTANT DRAWING N	
NO.	REVISIONS	DATE	BY	DATE 17.10.04	DAMIR MUHURDAREVIC, P.ENG. BRIDGE PROJECTS ENGINEER	1600070700-C0065	



<u> </u>	THE CITY OF V	WINNIPEG
Winnipeg	PUBLIC WORKS DEPART ENGINEERING DIVISION	MENT
SASKATCHEWAN	CITY DRAWING NUMBER P3487_17_503	

ipeg	PUBLIC WORKS DEPARTMENT ENGINEERING DIVISION							
CHEWAN AT STURGEON CREEK DINSTRUCTION		CITY DRAWING NUMBER P3487-17-502						
JNSTRUC	HON	SHEET	65	OF	69			
\L\\\\\\\	VALUITE BUYDMUDKS					Ī		

SASKATCHEWAN AVENUE ROADWORKS TRAFFIC MANAGEMENT 65 STAGE ONE