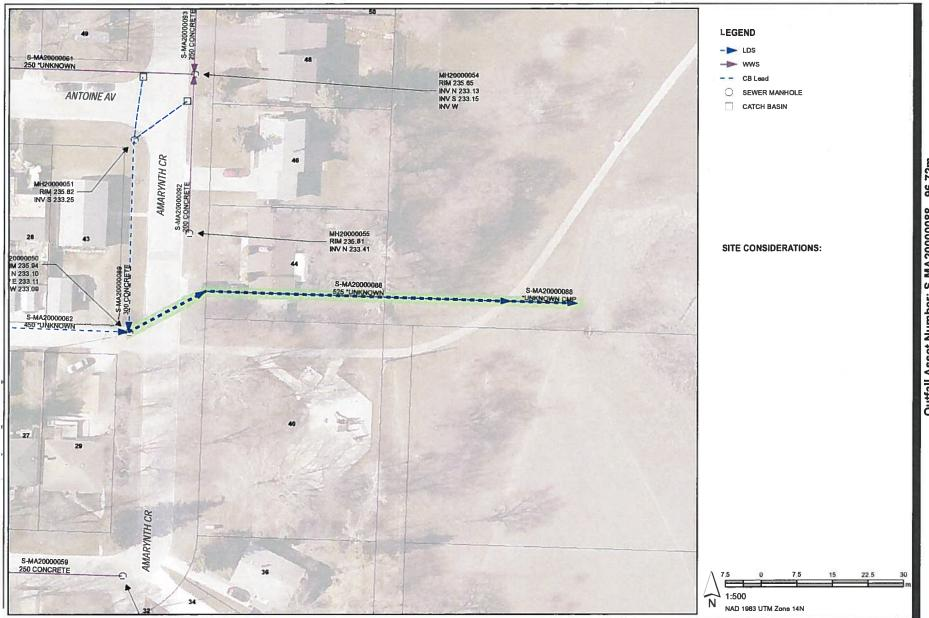
APPENDIX B – OUTFALL GENERAL LOCATION MAPS AND SITE SPECIFIC SUPPORTING DOCUMENTATION

AMARYNTH CRESCENT OUTFALL - (S-MA20000088)

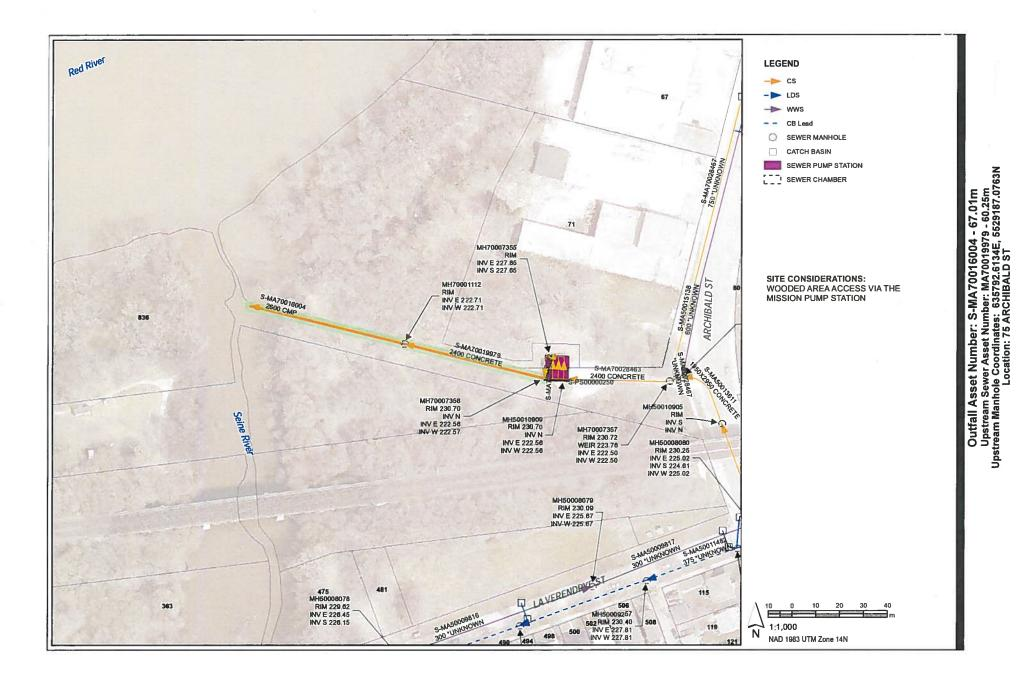
525 MILLIMETER DIAMETER LAND DRAINAGE SEWER OUTFALL LOCATED SOUTH OF 44 AMARYNTH CRESCENT AT STURGEON CREEK

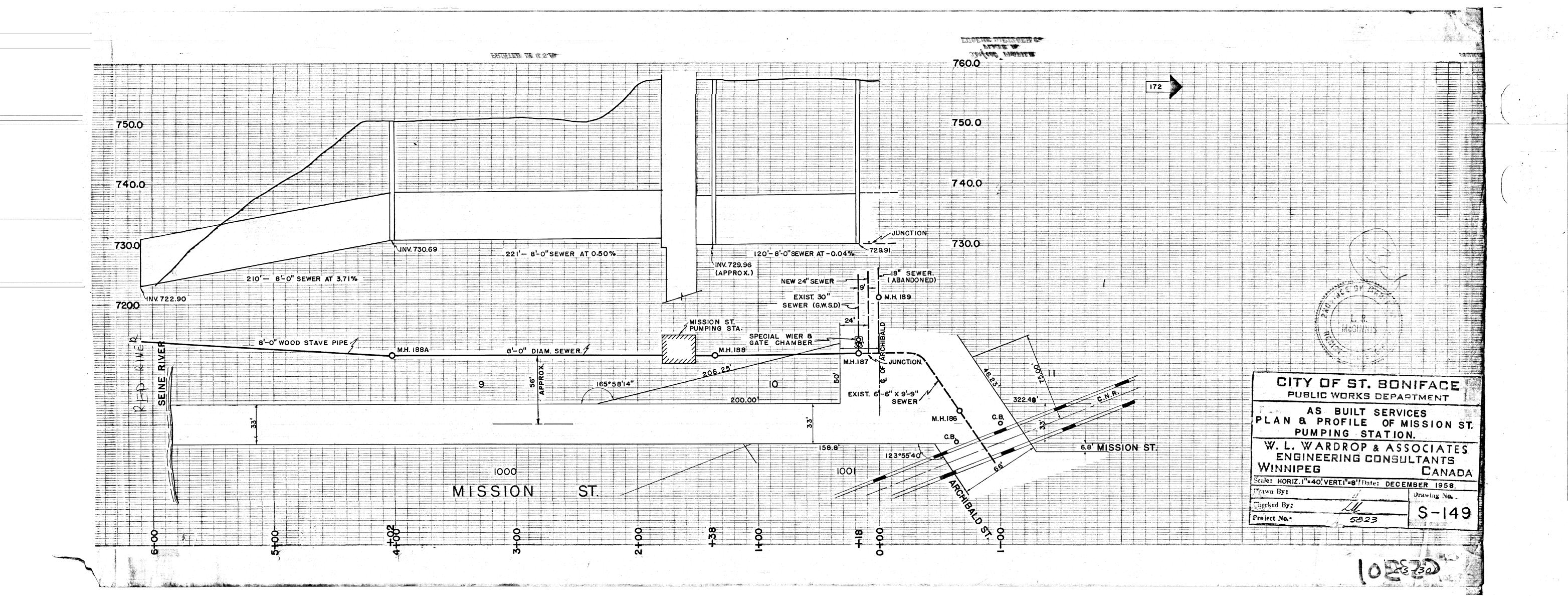


Outfall Asset Number: S-MA2000088 - 96.72m Upstream Sewer Asset Number: None - 0m Upstream Manhole Coordinates: 623143.2807E, 5527178.7199N Location: 44 AMARYNTH CR

ARCHIBALD STREET OUTFALL (S-MA70016004) AND UPSTREAM COMBINED SEWER PIPE (S-MA70019979)

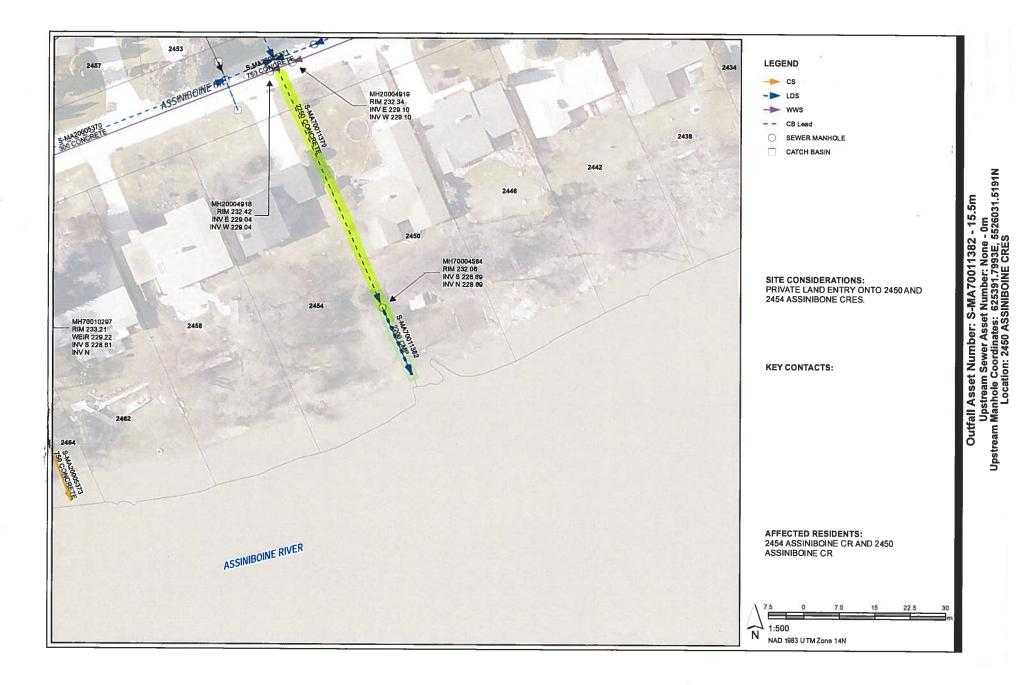
2600 MILLIMETER DIAMETER COMBINED SEWER OUTFALL AND 2400 MILLIMETER UPSTREAM COMBINED SEWER PIPE LOCATED SOUTH OF 71 ARCHIBALD STREET AT SEINE RIVER

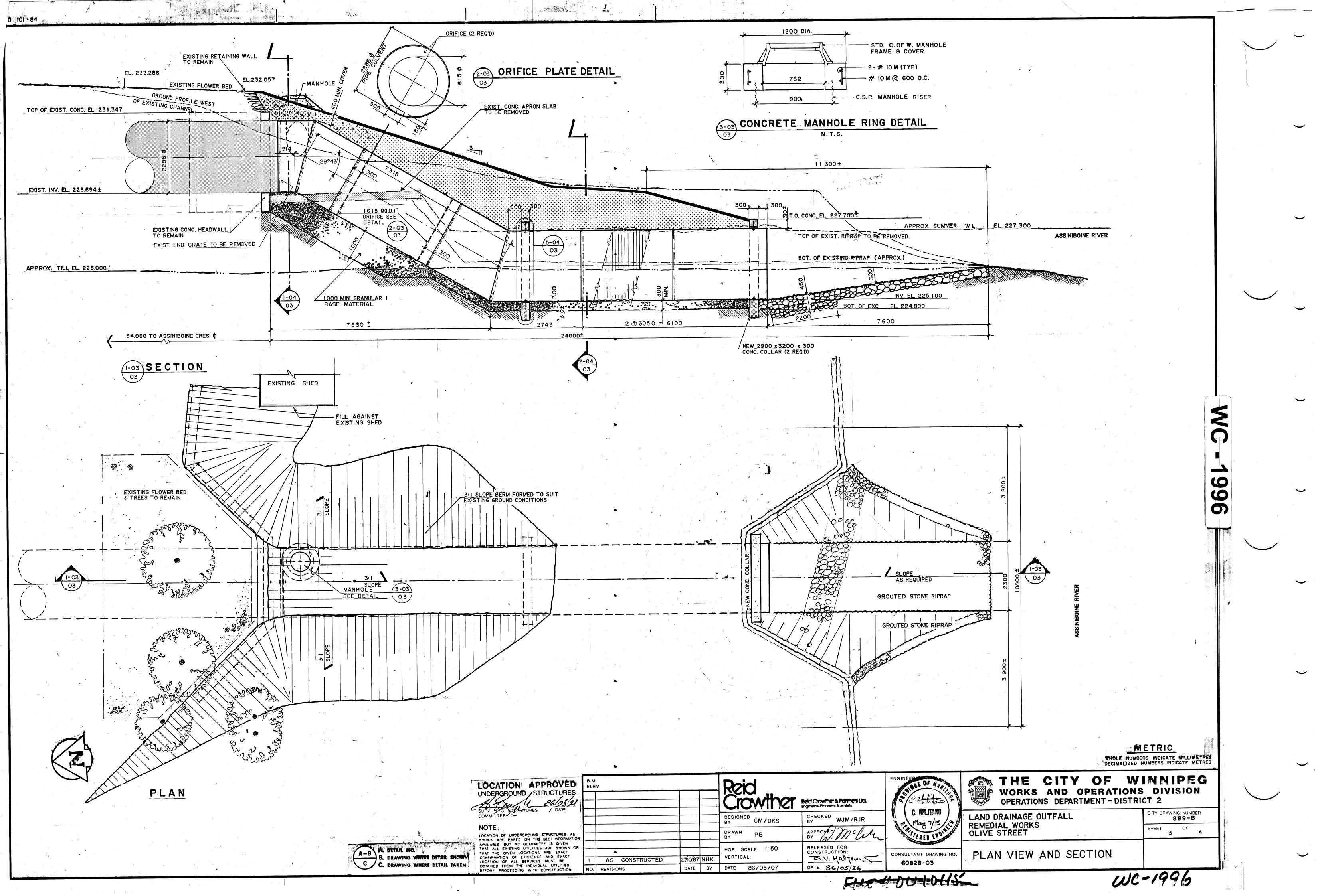




ASSINIBOINE CRESCENT OUTFALL (S-MA70011382) AND UPSTREAM LAND DRAINAGE SEWER PIPE (S-MA70011379)

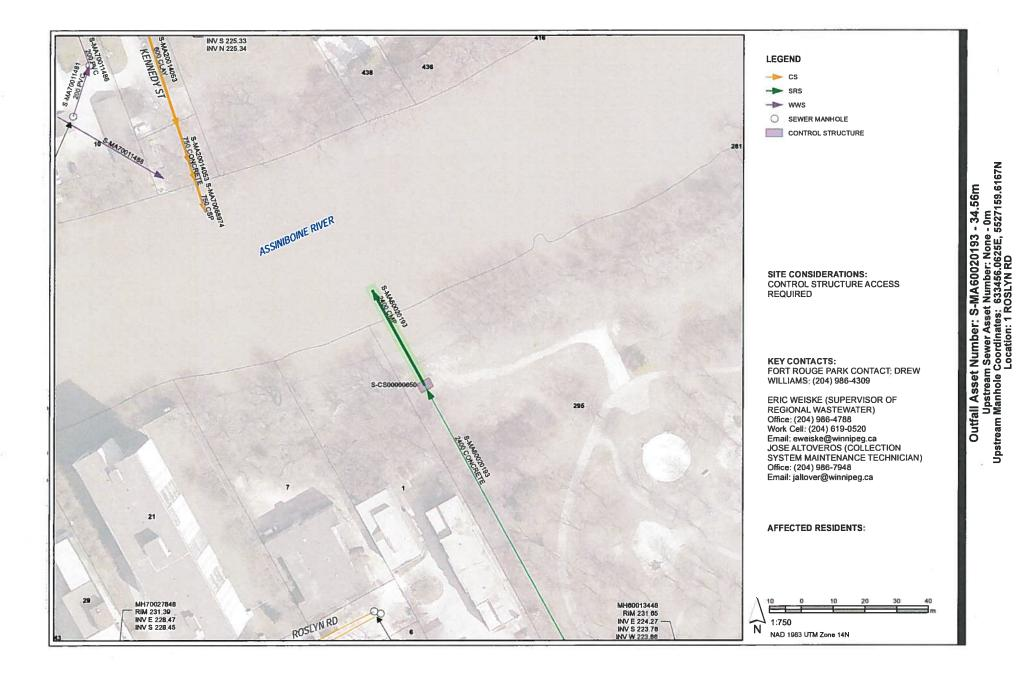
2200 MILLIMETER DIAMETER LAND DRAINAGE SEWER OUTFALL AND 2250 MILLIMETER UPSTREAM LAND DRAINAGE SEWER PIPE LOCATED BETWEEN 2450 AND 2454 ASSINIBOINE CRESCENT AT THE ASSINIBOINE RIVER.

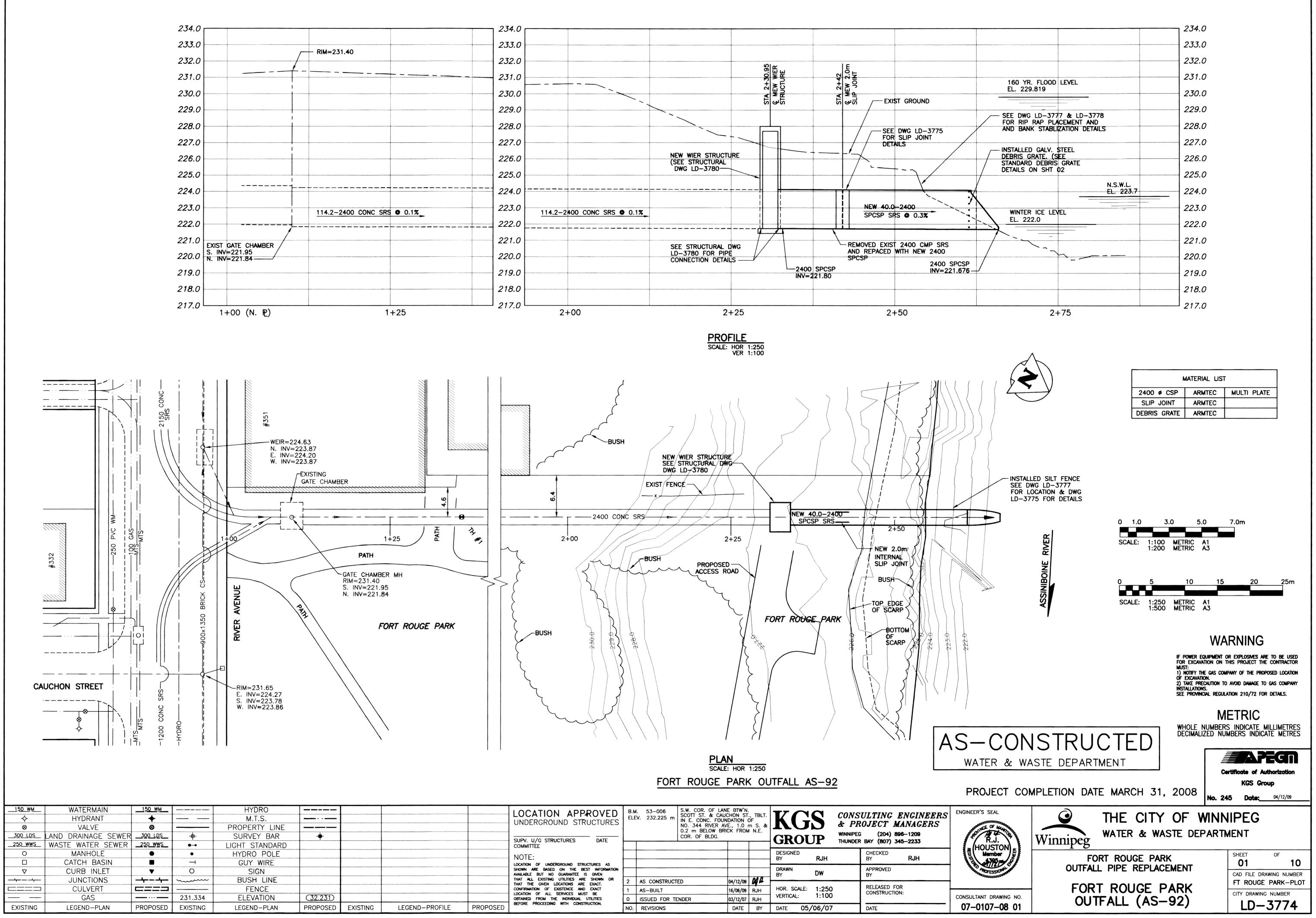




FORT ROUGE PARK OUTFALL - (S-MA60020193)

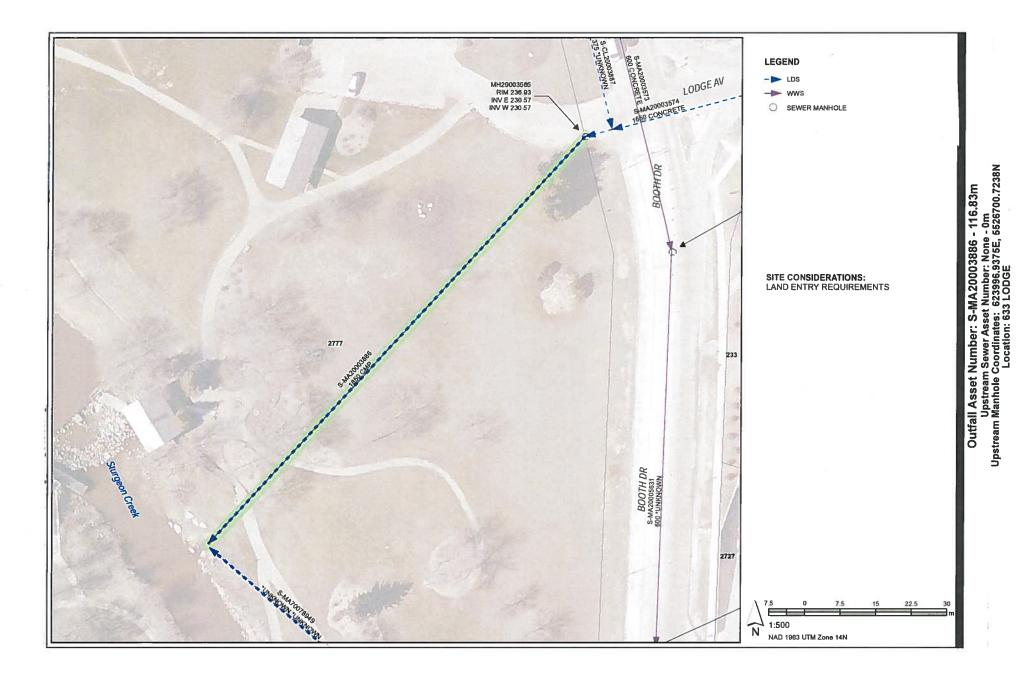
2400 MILLIMETER DIAMETER STORM RELIEF SEWER OUTFALL LOCATED IN FORT ROUGE PARK AT ASSINIBOINE RIVER

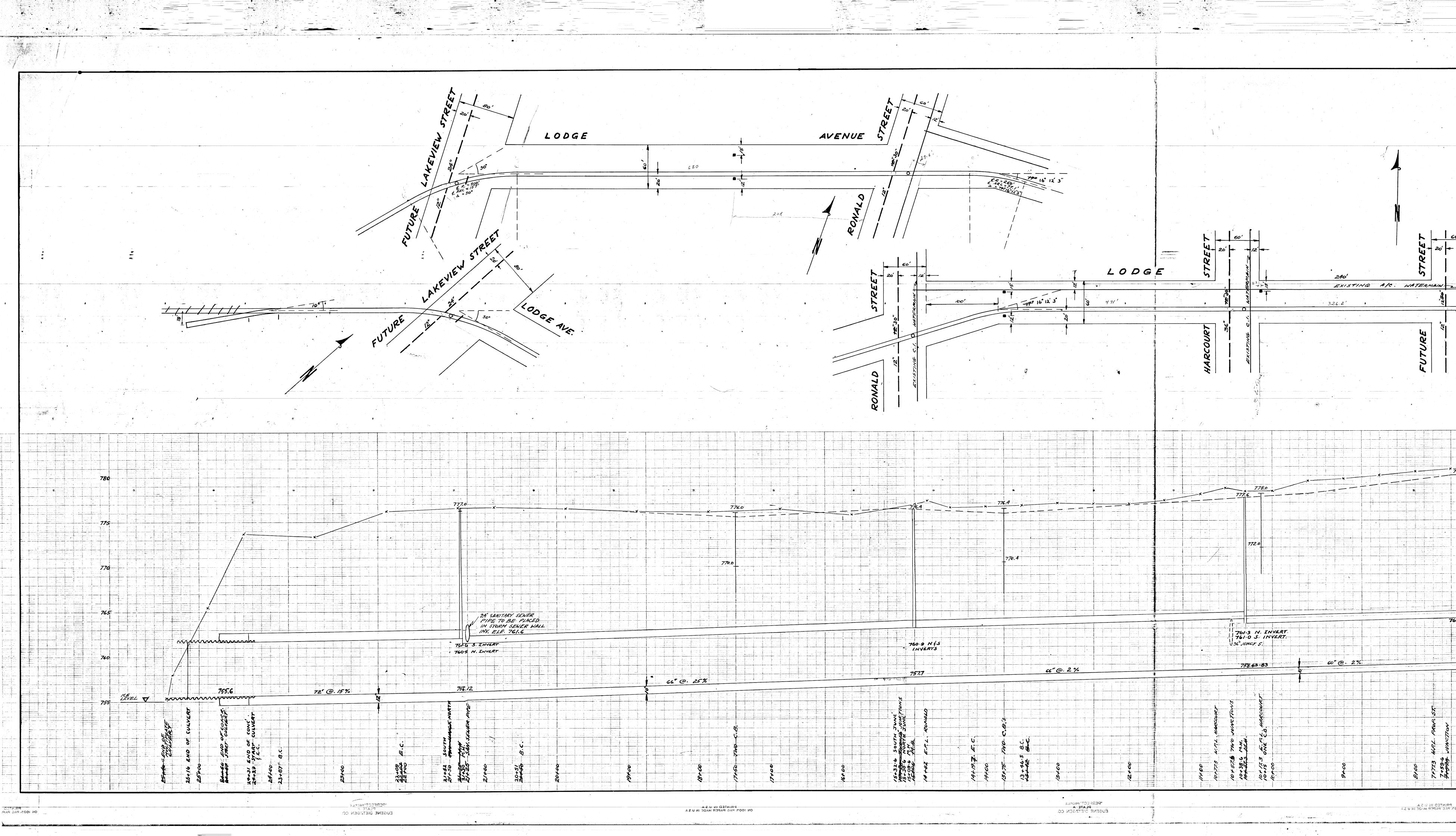




LODGE AVENUE OUTFALL - (S-MA20003886)

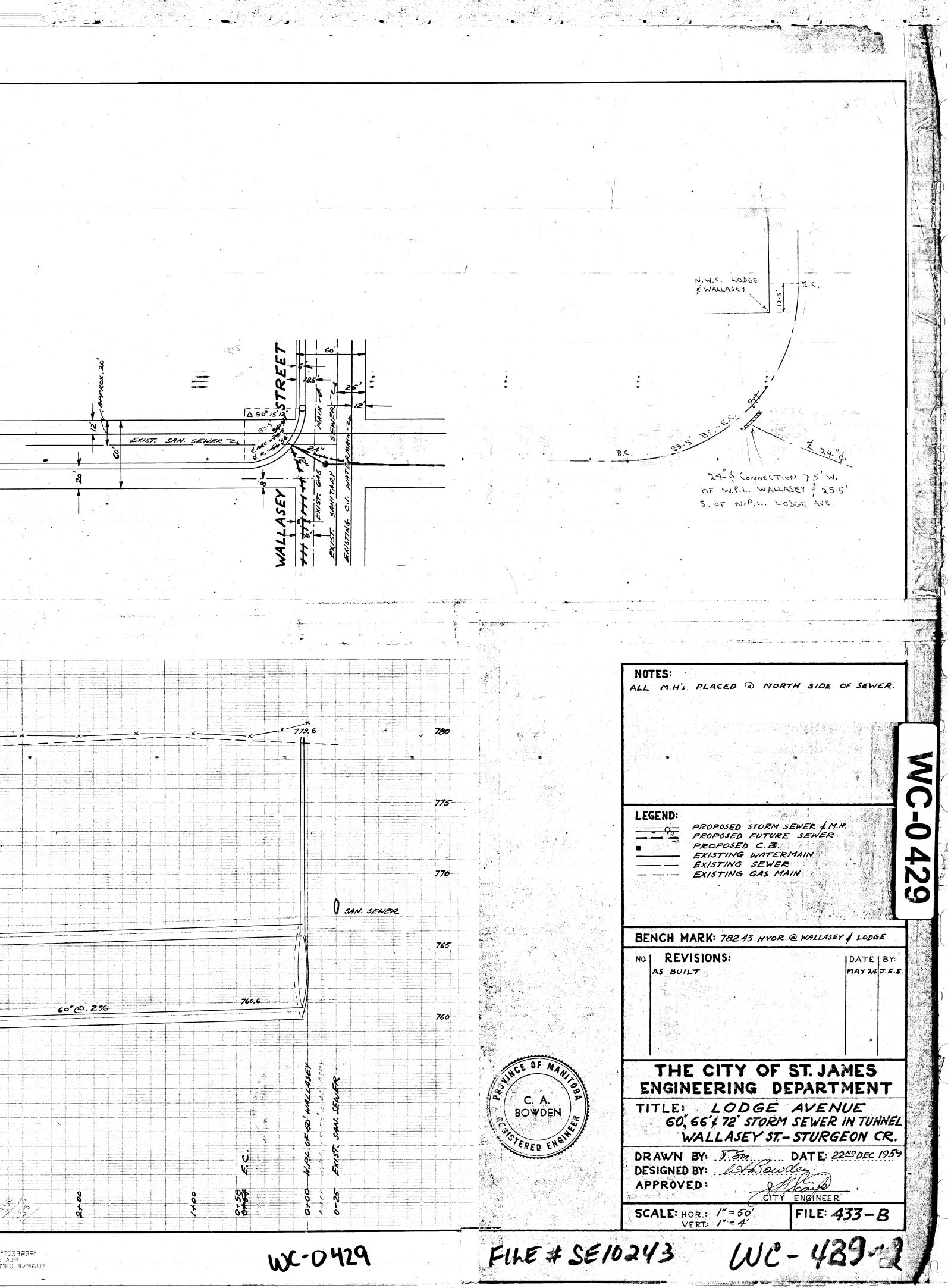
1850 MILLIMETER DIAMETER LAND DRAINAGE SEWER OUTFALL LOCATED WEST END OF LODGE AVENUE AT STURGEON CREEK





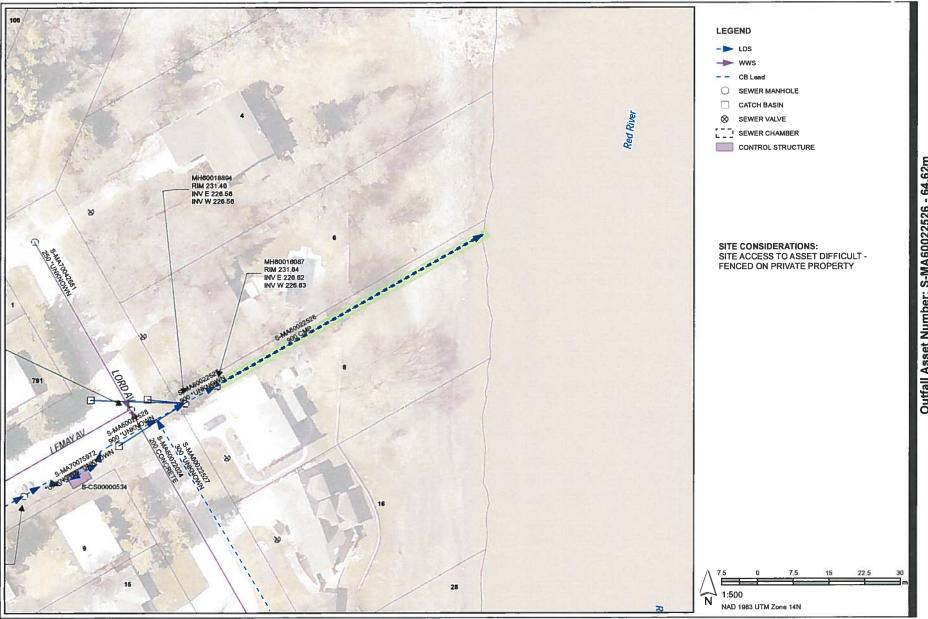
ана станата на станата Посто на станата на стан

STREET		TING A/C. WATERMAIN	BOT. 6'	NUE NUE
HARCOURT		S S S S S S S S S S S S S S S S S S S	336.41	
		× 780.6 × 780.6		× 779.8 × 779.8 = 179.2 × 779.4 × 7 × 7 × 7 × 7 × 7 × 7 × 7 × 7
	× <u>778.0</u> 777.6 777.6 777.0		Image: sector Imag	773.8
				O SAN. SEVER
	761.3 N. INVERT. 761.0 S. INVERT. V36" JUNCT S. 762.63.83		60* @. 2%	759.95
100 H. F. H.	27.5 740 VIII	05. 5. 5. 5. 5. 5. 5. 5. 5. 5. 5. 5. 5. 5		1232 - 233 - 232 - 232 232 - 232 -
L C		PRINTED IN U.S.A. ON 'OD'S RAG PAPER MADE IN U.S.A		RFECT"PROFILE PLATE A DE DIETZGEN CO.

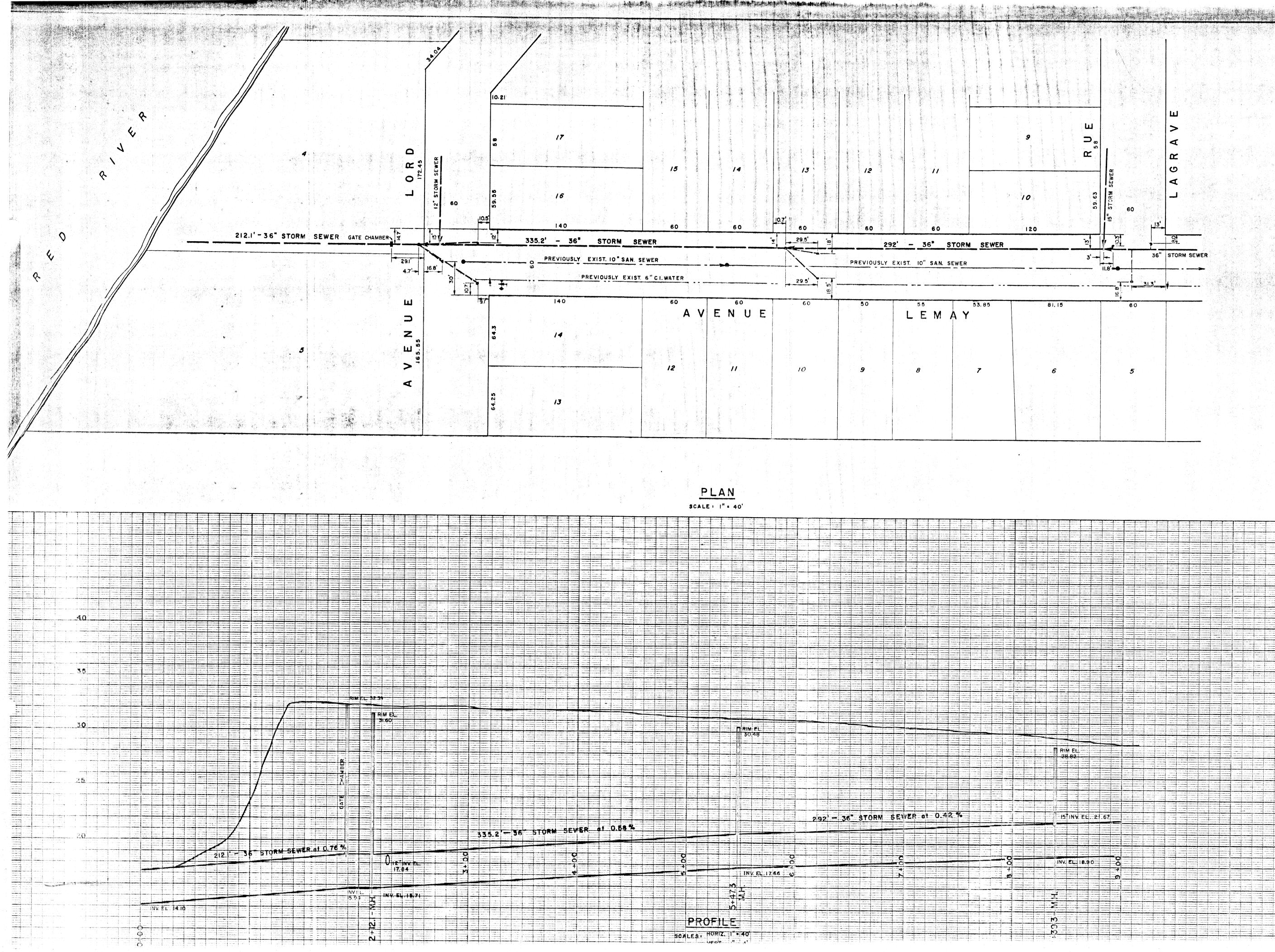


LEMAY AVENUE OUTFALL - (S-MA60022526)

900 MILLIMETER DIAMETER LAND DRAINAGE SEWER OUTFALL LOCATED EAST END OF LODGE AVENUE AT RED RIVER



Outfall Asset Number: S-MA60022526 - 64.62m Upstream Sewer Asset Number: None - 0m Upstream Manhole Coordinates: 633834.6719E, 5514650.2987N Location: 8 LEMAY

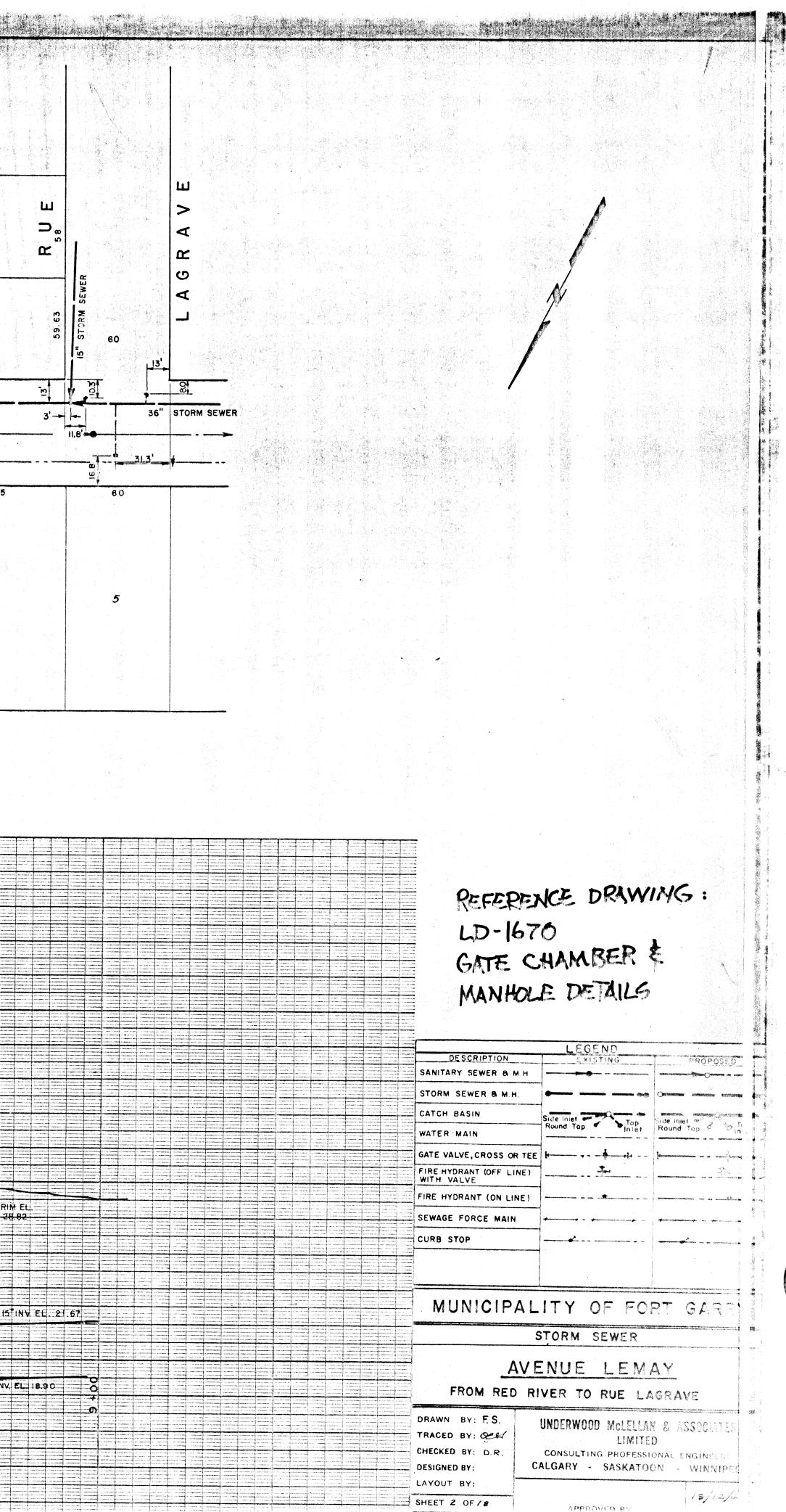


E Nither Anna - Anna - Anna Anna Anna Anna Anna	en e ensemente	tter ti meticalungu		maka shhqada e si	1	in the second
		tek pspre			<u>e na konzeli se ezeri</u> 1. juli - a se ezeri 1. juli - a se ezeri	
17	- 15	14	13	2		9
16	60	60				10
	EWER		60 29.5' <u>σ</u>	60 292'	60 - 36" STORM	SEWER
O PREVIOUSLY EXIST. IO SAN S	SEWER				T. IO" SAN. SEWER	
PREVIOUSLY EXIST	6"CI.WATER	and the second	29.5' in @			
140	60 AV	⁶⁰ ΝUΕ	03	50	LEMAY	53.85 81,15
	12		10		8	7 6
1 3						

PLAN

SCALE : 1" * 40'

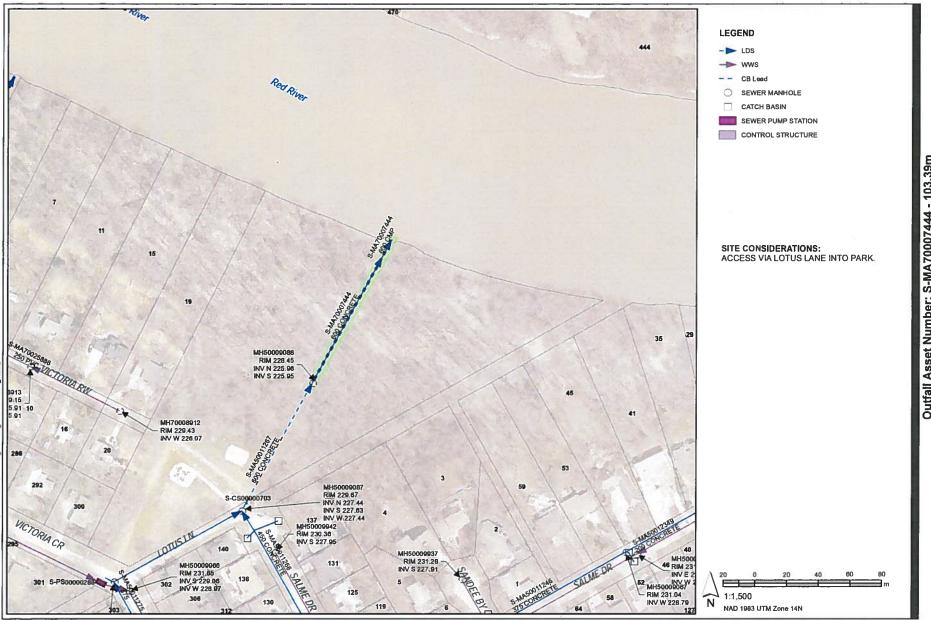
- 1997 - 1997 - 1997 - 1997 1997 - 1997 - 1997 - 1997 - 1997 1997 - 1997 - 1997 - 1997 - 1997 - 1997 - 1997 - 1997 - 1997 - 1997 - 1997 - 1997 - 1997 - 1997 - 1997 - 1997	-			Í.	 1		F		ŦŦ		F F	11			7	1		· ······	. * ••••		8.4 	-	1 1						1 - 1		<u> </u>	1		- <u>-</u>	T
																					1. (1.) (1.														
																, i l																			
															*																				
																	And a second sec							_											
																												-							
																	· · · · · · · · · · · · · · · · · · ·																		
																	1																		
											 Comparison from a straining of the second sec				an () 1975 - José Alexandro 1975 - José Alexandro 1977 - José Alexandro 1977 - José Alexandro 1977 - José Alexandro																				
												 All all all all all all all all all all						i i i i i i i i i i i i i i i i i i i																	
· · · · · · · · · · · · · · · · · · ·																	••••••••••••••••••••••••••••••••••••••																_		
								·																									-		
													RIM E																						
													<u>30</u> 48				······																		
											 Constraints and a second second																		-					m	RI
																																			-56
																															1				
															famburde de			4		36"	47				> at	0.	42.	%							-15
					.58	4													+	-20		Unix								in the second second					
51	ORN	-SE	¥*6-	N																											in manuala				
			8						g							0								C							-0.				
			+ ==													<u>_</u>		a da a successione													0 +				NV.
			\$						<u></u>					2,17										N_							0				
								_								÷.				1															
															la construction de la construcción de la construcción de la construcción de la construcción de la construcción la construcción de la construcción d la construcción de la construcción d																			Ż	
			=									Ω_{\pm}																						2	
										280	FIL	6																						m m	
	_		_			-F. 1									••••••••••••••••••••••••••••••••••••••																			Ć	



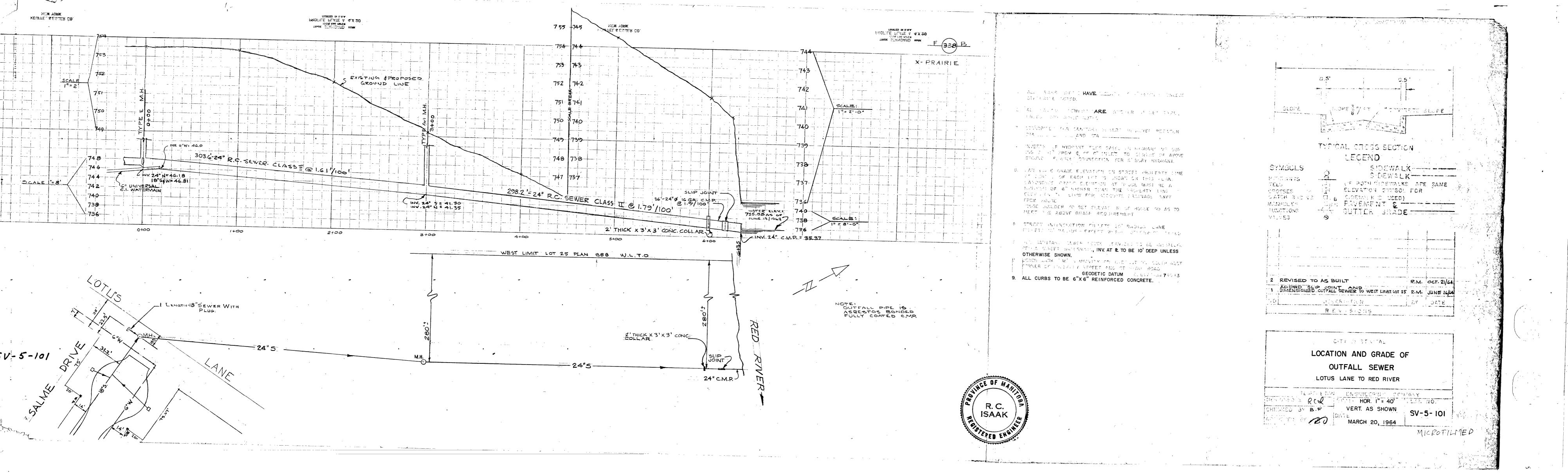


LOTUS LANE OUTFALL - (S-MA70007444)

600 MILLIMETER DIAMETER LAND DRAINAGE SEWER OUTFALL LOCATED NORTH EAST END OF LOTUS LANE AT RED RIVER

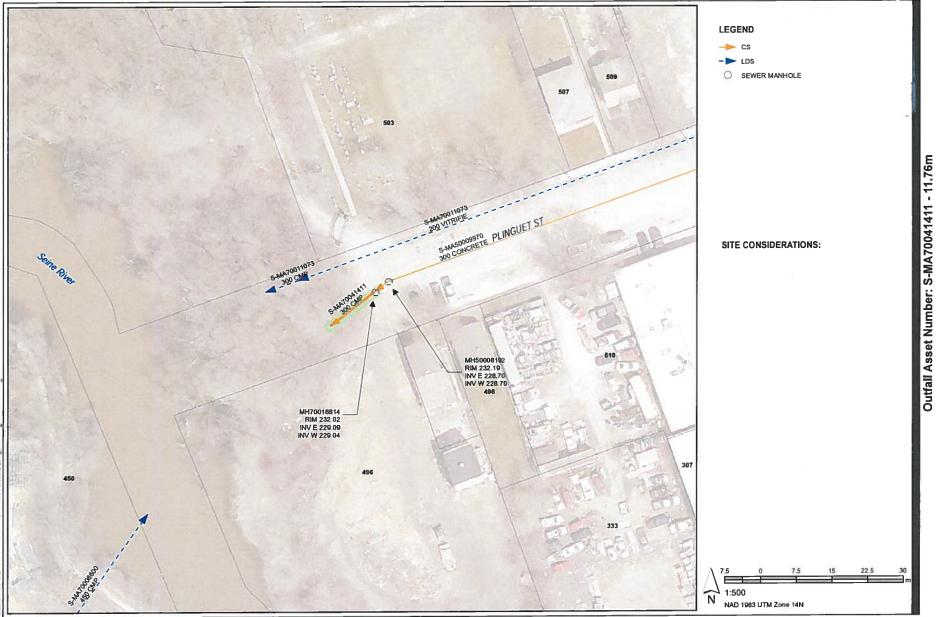


Outfall Asset Number: S-MA70007444 - 103.39m Upstream Sewer Asset Number: None - 0m Upstream Manhole Coordinates: 634666.2884E, 5522585.7339N Location: 19 VICTORIA ROW



RUE PLINGUET OUTFALL - (S-MA70041411)

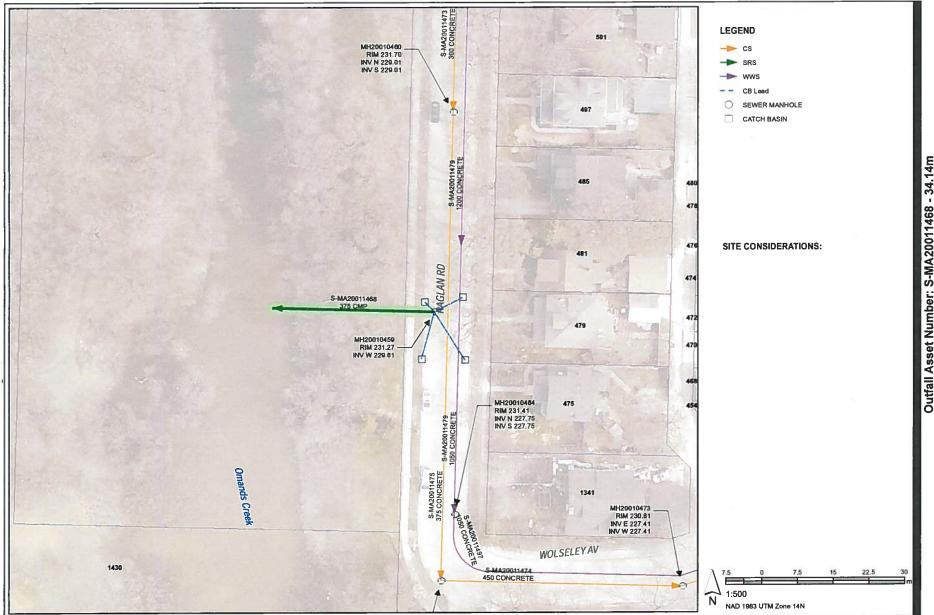
300 MILLIMETER DIAMETER COMBINED SEWER OUTFALL LOCATED WEST END OF RUE PLINGUET AT SEINE RIVER



Outfall Asset Number: S-MA70041411 - 11.76m Upstream Sewer Asset Number: None - 0m Upstream Manhole Coordinates: 636095.9541E, 5528394.7429N Location: 503 RUE PLINGUET

RAGLAN ROAD OUTFALL - (S-MA20011468)

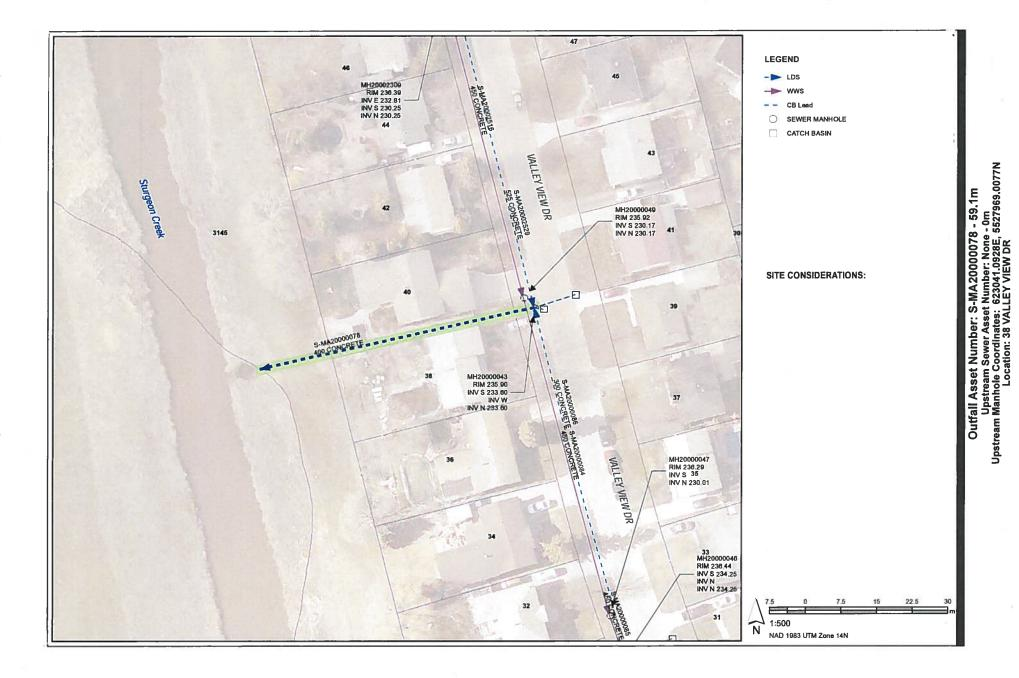
375 MILLIMETER DIAMETER LAND DRAINAGE SEWER OUTFALL LOCATED OPPOSITE OF 471 RAGLAN ROAD AT OMANDS CREEK



Outfall Asset Number: S-MA20011468 - 34.14m Upstream Sewer Asset Number: None - 0m Upstream Manhole Coordinates: 629960.7655E, 5526838.7751N Location: 479 RAGLAN RD

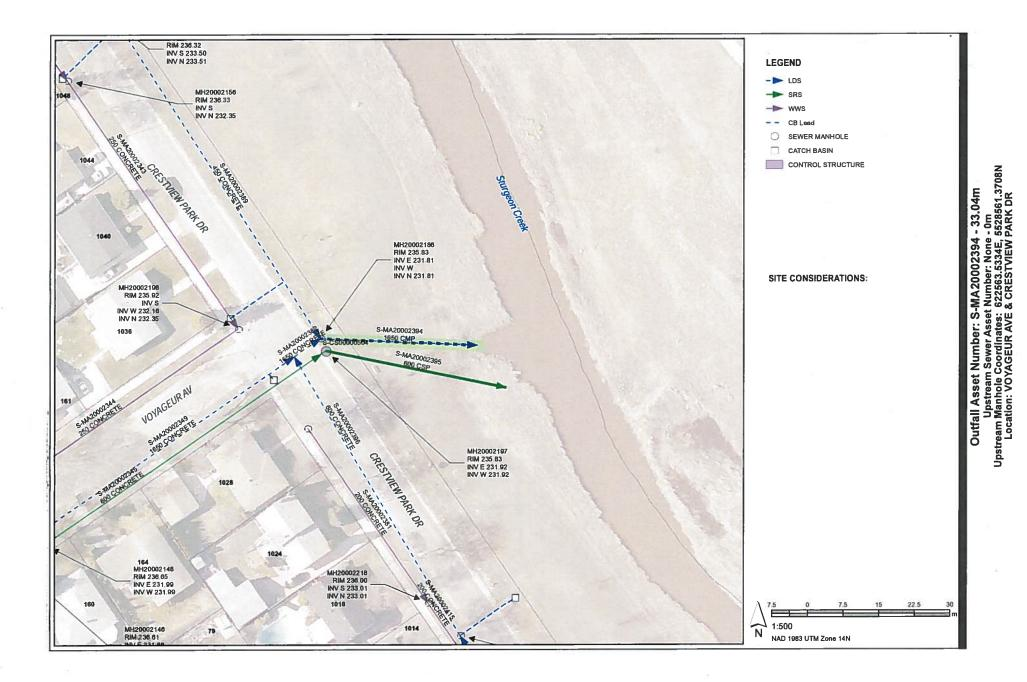
VALLEY VIEW DRIVE OUTFALL - (S-MA20000078)

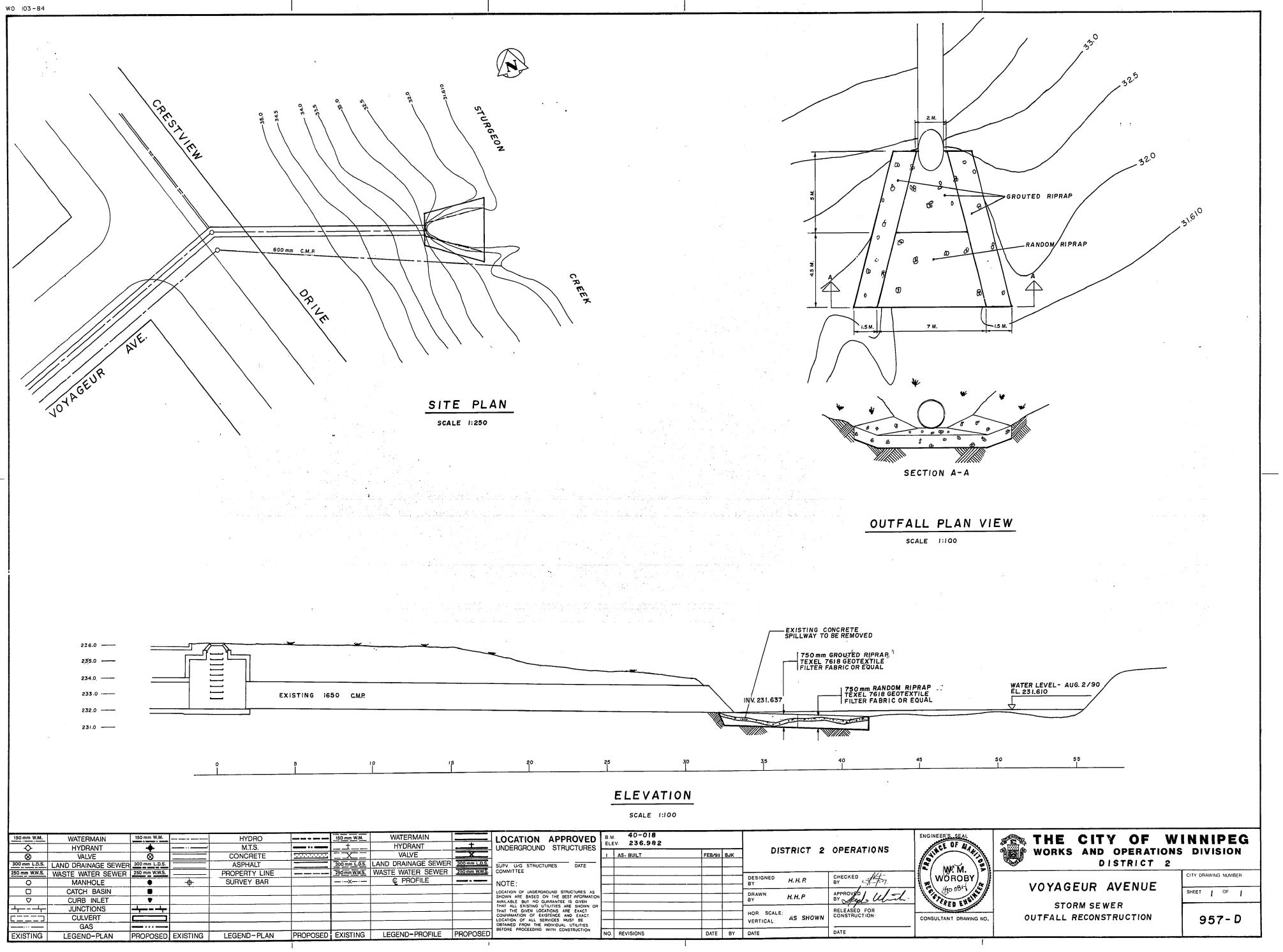
400 MILLIMETER DIAMETER LAND DRAINAGE SEWER OUTFALL LOCATED BETWEEN 40 AND 38 VALLEY VIEW DRIVE AT STURGEON CREEK



VOYAGEUR AVENUE OUTFALL - (S-MA20002394)

1650 MILLIMETER DIAMETER LAND DRAINAGE SEWER OUTFALL LOCATED NORTHEAST END OF VOYAGEUR AVENUE AT STURGEON CREEK





WELLINGTON CRESCENT OUTFALL - (S-MA60006745)

450 MILLIMETER DIAMETER LAND DRAINAGE SEWER OUTFALL LOCATED BETWEEN THE ST. JAMES BRIDGES AT ASSINIBOINE RIVER

