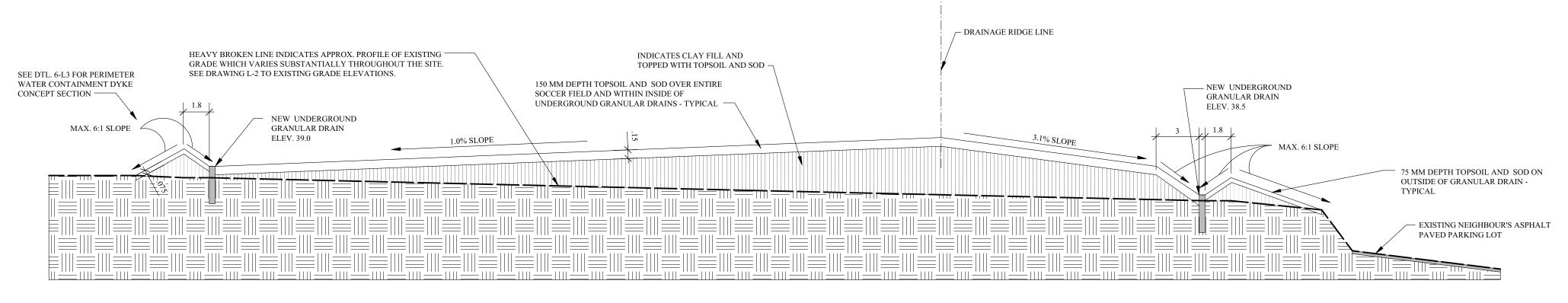
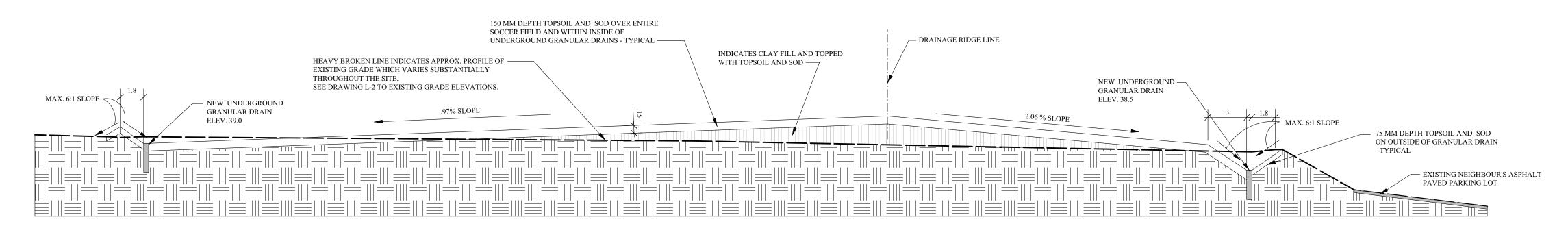


SCHEMATIC NORTH/SOUTH SOCCER FIELD CROSS SECTION L3 Scale: NTS: 1 horizontally 4 vertically

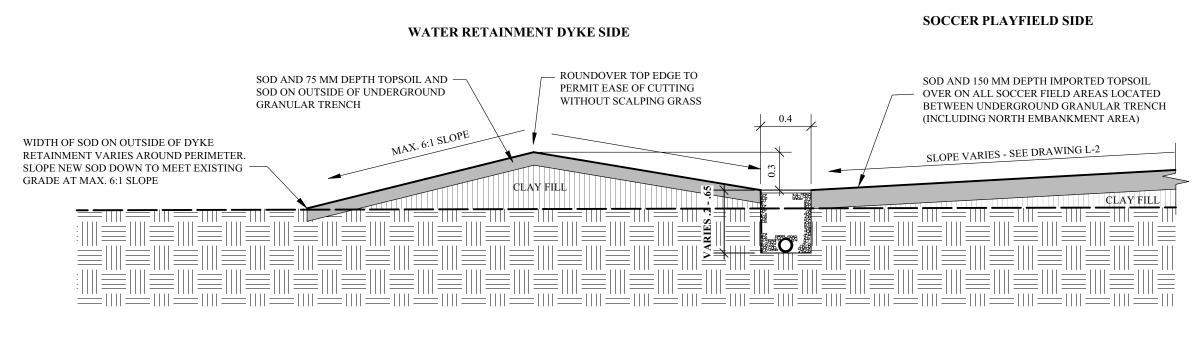


4 SCHEMATIC SOUTH END OF SOCCER FIELD CROSS SECTION L3 Scale: NTS: 1 horizontally 4 vertically

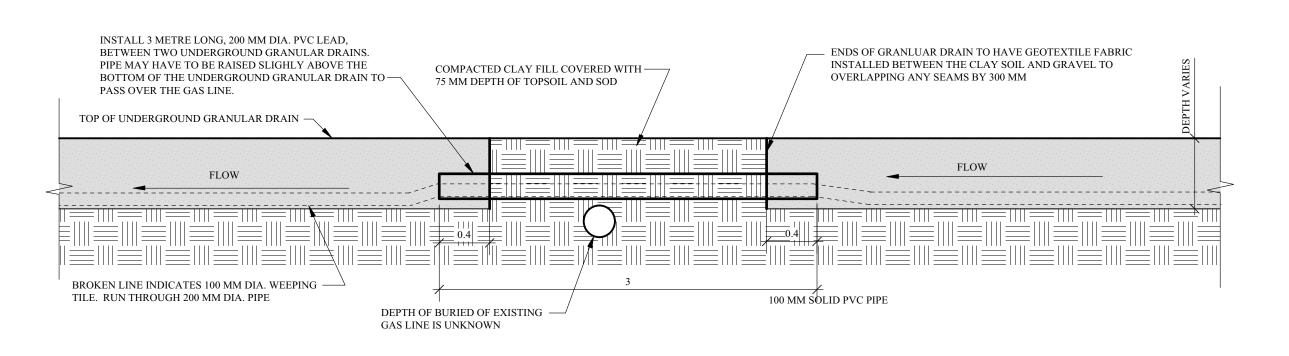


5 SCHEMATIC NORTH END OF SOCCER FIELD CROSS SECTION

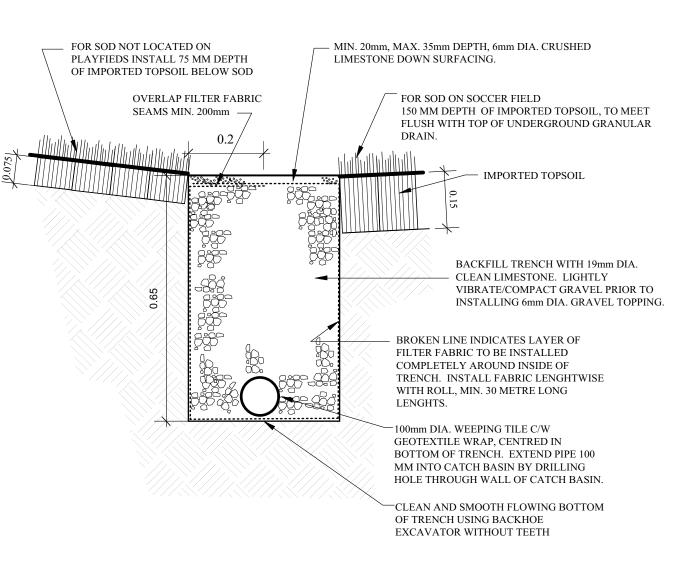
L3 Scale: NTS: 1 horizontally 4 vertically



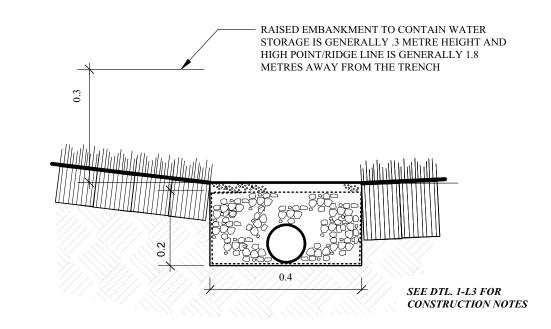
6 TYPICAL WATER RETAINMENT DYKE SECTION
L3 Scale: 1:30



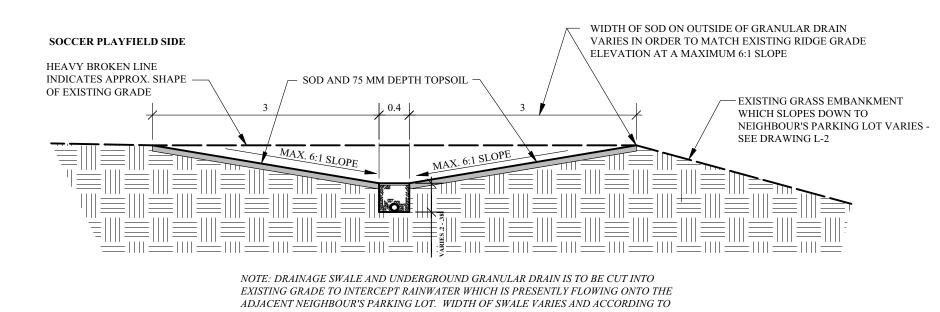
8 CONSTRUCTION SECTION BY UNDERGROUND GAS LINE CONFLICTS



1 UNDERGROUND CHANNEL SECTION @ DEEPER POINT L3 Scale: 1:10



2 UNDERGROUND DRAINAGE SECTION @ SHALLOWER POINT



MAX. 6:1 SIDE SLOPES ON THE EMBANKMENT FIELD 2 WEST GRANULAR DRAIN SECTION



PROJECT TITLE	NO.	REVISIONS	BY	DATE
STURGEON ROAD ATHLETIC FIELDS				
DRAWING TITLE  GRADING DETAILS	1480	RECH LANDSCA Wellington Crescent ech@mts.net R3	Winnip	

ONADINO DE LAILO

ORIGINAL SHEET: 24" x 36" –