

GARFIELD STREET NORTH/SHERBURN STREET ALLEY

MATCH EX. GRADES

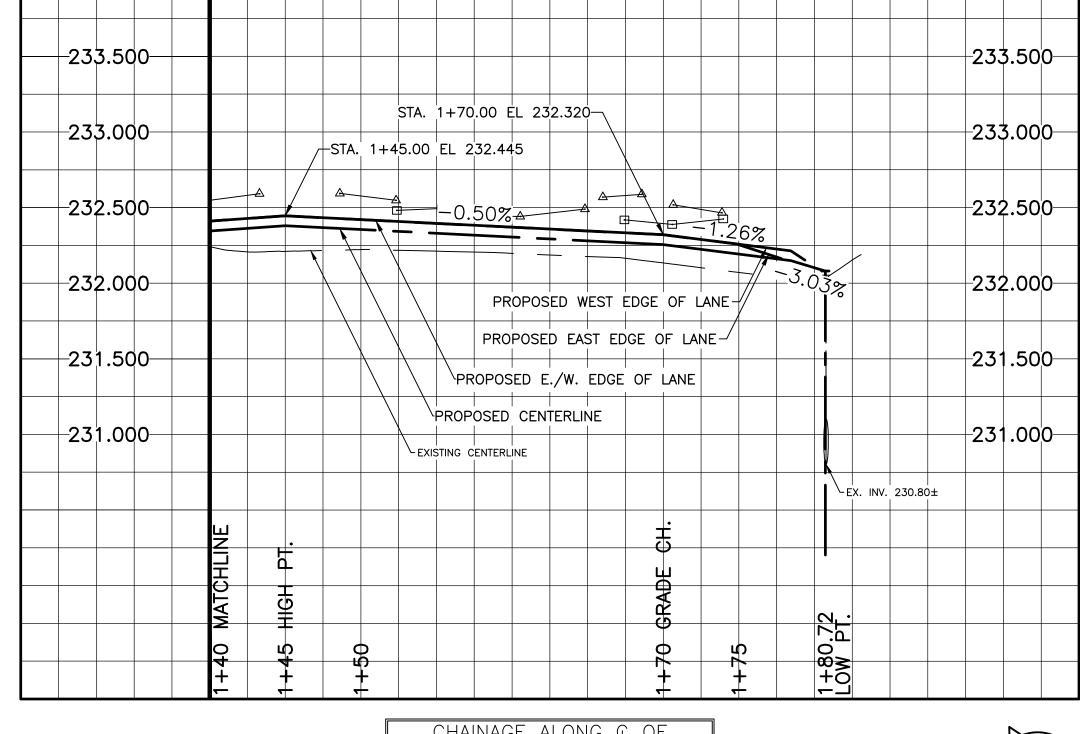
"Description of property limits, and existing and/or proposed features relative to

1150 SHERBURN

1200 SHERBURN

/ JOINTS (TYP)

MATCHLINE - 1+40



CHAINAGE ALONG Q OF PUBLIC RIGHT-OF-WAY

REMOVE EX. CATCH BASIN AND REPLACE CATCH BASIN  $\neg$ COMPLETE W/ MANHOLE FRAME AND GRATED COVER AS PER SD-025, CONNECT TO EX. 300mm CS.

# GARFIELD STREET NORTH/SHERBURN STREET ALLEY

RIM ELEV. 232.080

1199

GARFIELD

FOR CONTINUATION SEE

DWG 151-13889-00-21

INV. 230.80 SUBDRAIN INV. 231.17

1197

GARFIELD

SHERBURN

SHERBURN



NOTES:

1. ISOLATE EXISTING HYDRO POLES AS DIRECTED BY

2. RENEW EXISTING APPROACHES AS DIRECTED BY

GEOGRID TO BE DETERMINED BY CONTRACT

4. ADJUSTMENTS TO PROPOSED CROSSFALL, WHERE

5. MODIFIED BARRIER CURB TO BE USED FOR CURB

RENEWAL AT RADII AS DIRECTED BY CONTRACT

6. EX. MANHOLES, CATCHBASINS, GATE VALVES AND OTHER APPURTENANCES TO BE ADJUSTED AS DIRECTED BY

3. ADDITIONAL EXCAVATION AND INSTALLATION OF SUBGRADE

REQUIRED, ARE TO BE DETERMINED BY CONTRACT ADMINISTRATOR TO SUIT EXISTING DRIVEWAYS,

CONTRACT ADMINISTRATOR

CONTRACT ADMINISTRATON

CONTRACT ADMINISTRATOR

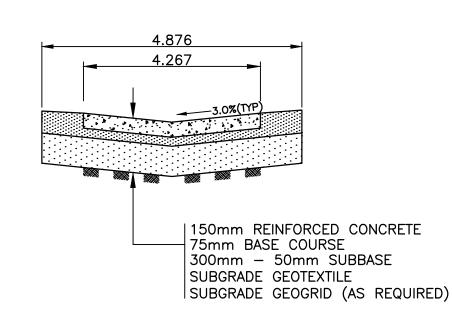
ADMINISTRATOR

APPROACHES, ETC.

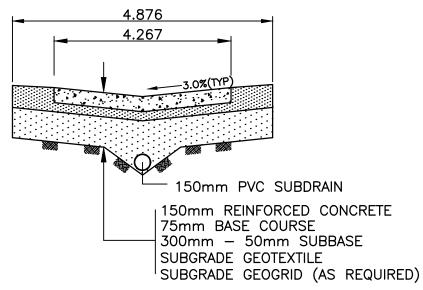
ADMINISTRATOR

4.267 150mm REINFORCED CONCRETE 75mm BASE COURSE300mm - 50mm SUBBASE SUBGRADE GEOTEXTILE SUBGRADE GEOGRID (AS REQUIRED)

# TYPICAL ALLEY CROSS SECTION N.T.S.



## TYPICAL ALLEY CROSS SECTION N.T.S.



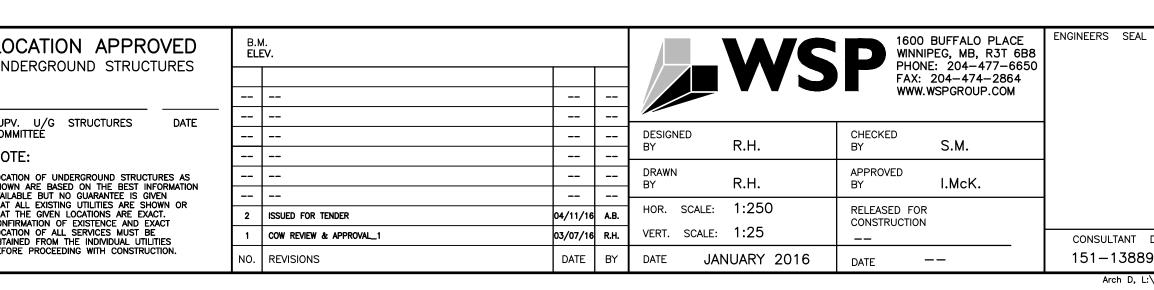
TYPICAL ALLEY CROSS SECTION N.T.S.

#### Certificate of Authorization **W3P Canada Inc.** No. 5750 Date: Month DD, YYYY

CITY DRAWING NO.

SHEET 1 OF 2

	these limits of makes no rep accurate. WS	of property limits, and existing and sisting and sisting the sister of t	represent a Lego e property limit ir damages, if any, s	al Survey. WSP nformation is suffered by any						
	·	WATERMAIN	<b>—·—</b>	·-	M.T.S.	·		WATERMAIN		LOCA
	<del>-</del> ф-	HYDRANT			TRAFFIC SIGNAL			VALVE		UNDER
	8	VALVE	8		CONCRETE/ASPHALT			LAND DRAINAGE SEWER		ONDER
	8	CURB STOP			SIDEWALK			WASTE WATER SEWER		1
		WASTE WATER SEWER			CURB RAMP			CENTERLINE		SUPV. U
		LAND DRAINAGE SEWER			PROPERTY LINE			SOUTH & EAST GUTTER		COMMITTE
		C.B. LEAD		32.00	ELEVATIONS	32.000		NORTH & WEST GUTTER		NOTE:
	0	MANHOLE	•		TEST HOLE LOCATION	<b>♦</b> TH#	<del></del>	S. & E. PAD/GARG.		LOCATION (
		CATCH BASIN					<u> </u>	N. & W. PAD/GARG.		SHOWN ARI AVAILABLE
		GAS								THAT ALL E THAT THE C CONFIRMATI
		HYDRO								LOCATION ( OBTAINED I
ł	EXISTING	LEGEND — PLAN	PROPOSED	EXISTING	LEGEND — PLAN	PROPOSED	EXISTING	LEGEND - PROFILE	PROPOSED	BEFORE PF



1191

1193

(232.445)

1200 SHERBURN

SHERBURN



### THE CITY OF WINNIPEG PUBLIC WORKS DEPARTMENT

2016 AL	LEY	RECONSTRUCTI	ON -	CONTRACT
GARFIELD	STR	EET/SHERBURN	STREET	ALLEY

FROM	SHERBURN	STREET	то	E./W.	TEE	
				•		

317-2016

151-13889-00 **-20 | CONCRETE PAVEMENT** Arch D, L:\Projects\2015\151-13889-00 2016 Alley Reconstructions (S.M.)\03 DWGS\02 Working Dwgs\04 Civil\Contract 2\Garfield St N\_Sherburn St.dwg, 11/04/2016 3:59:57 PM