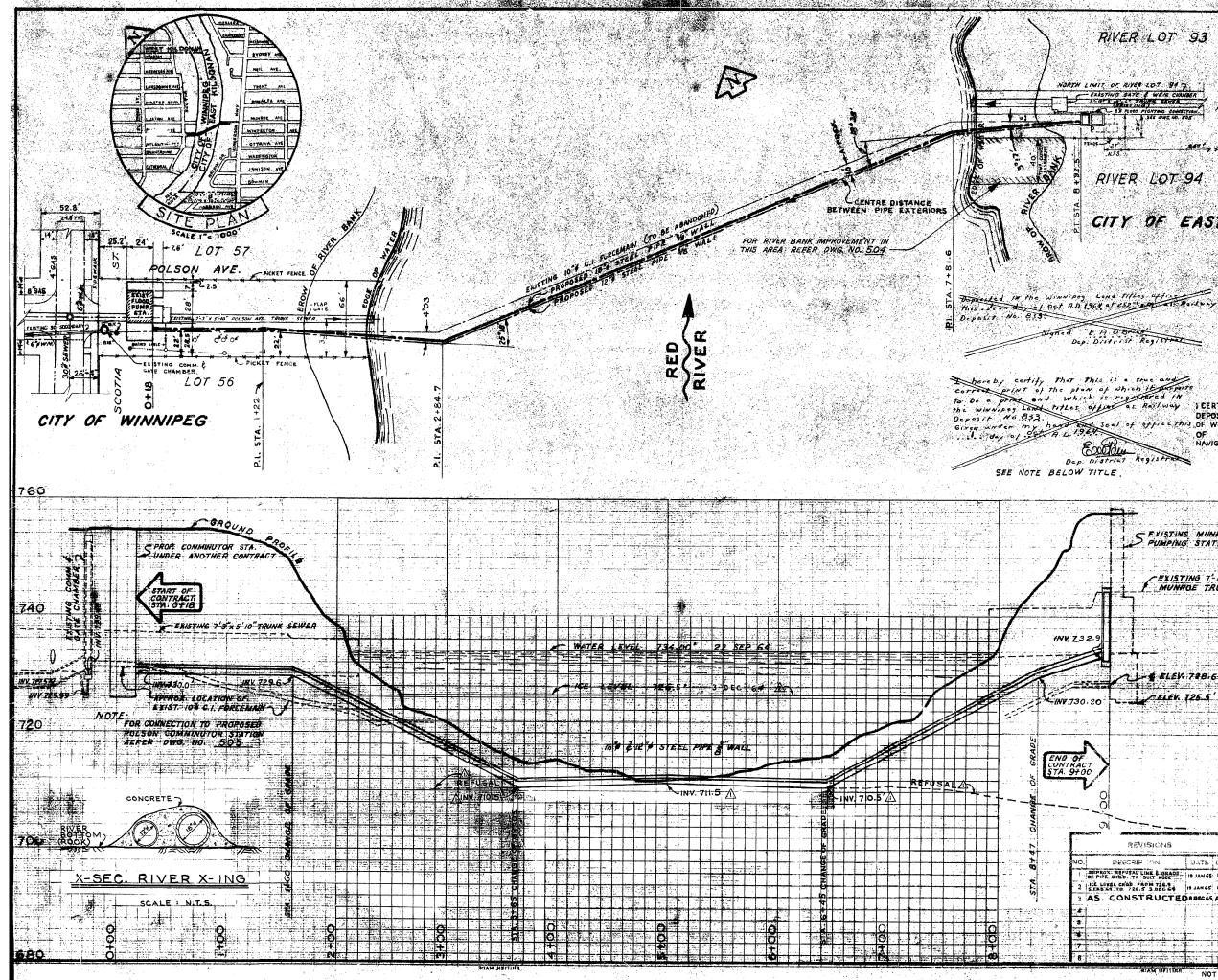
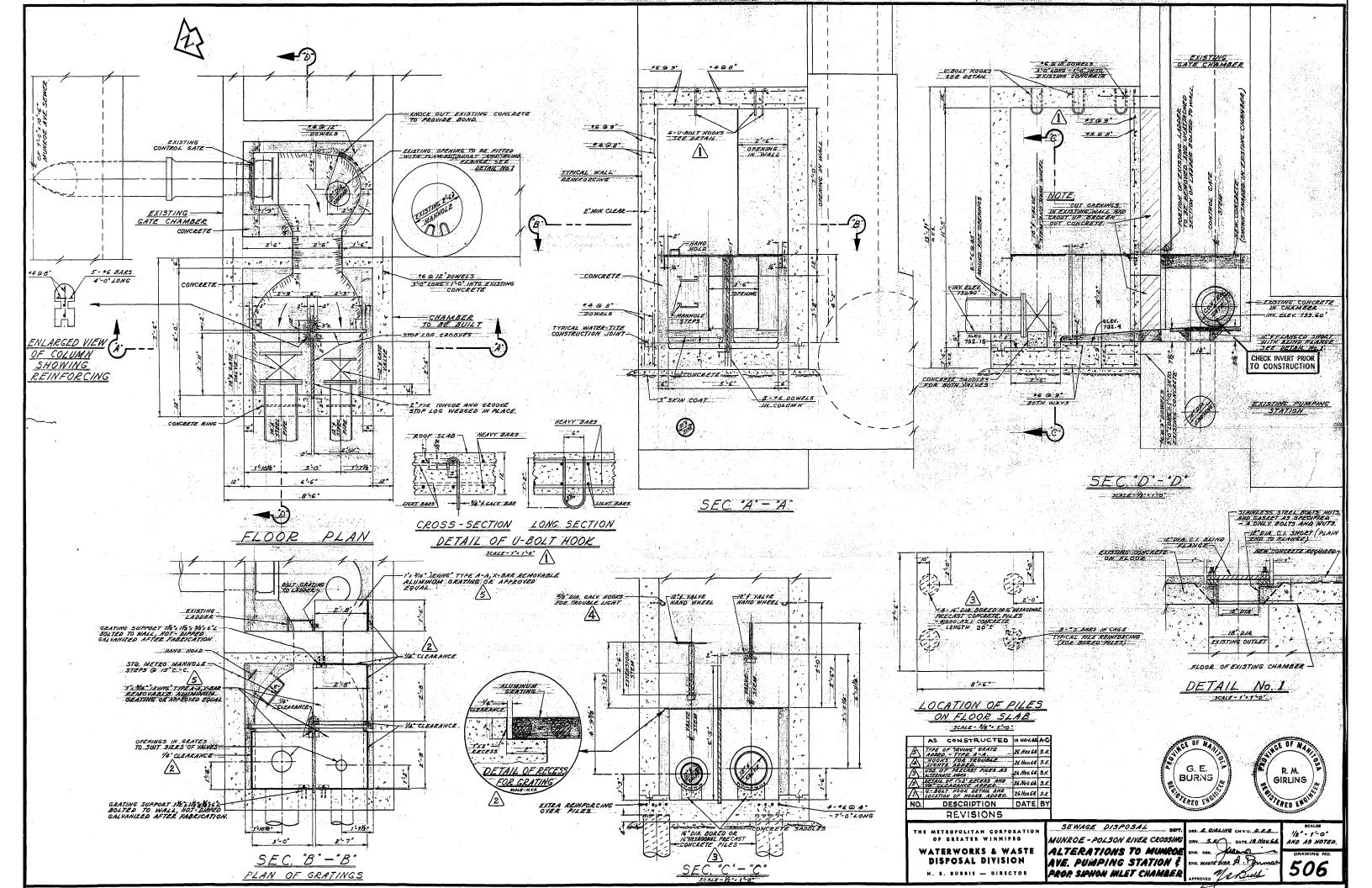
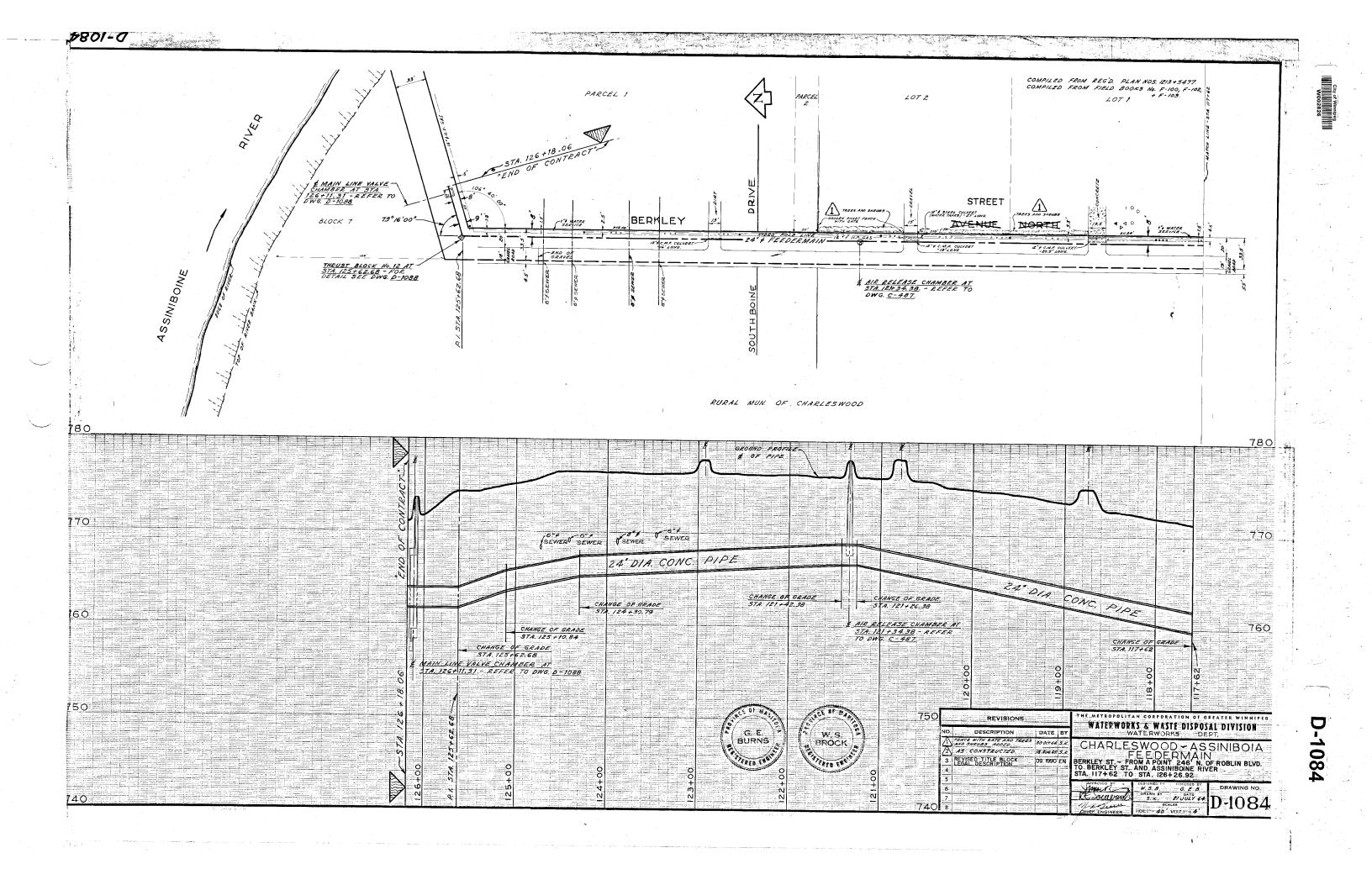
Appendix A

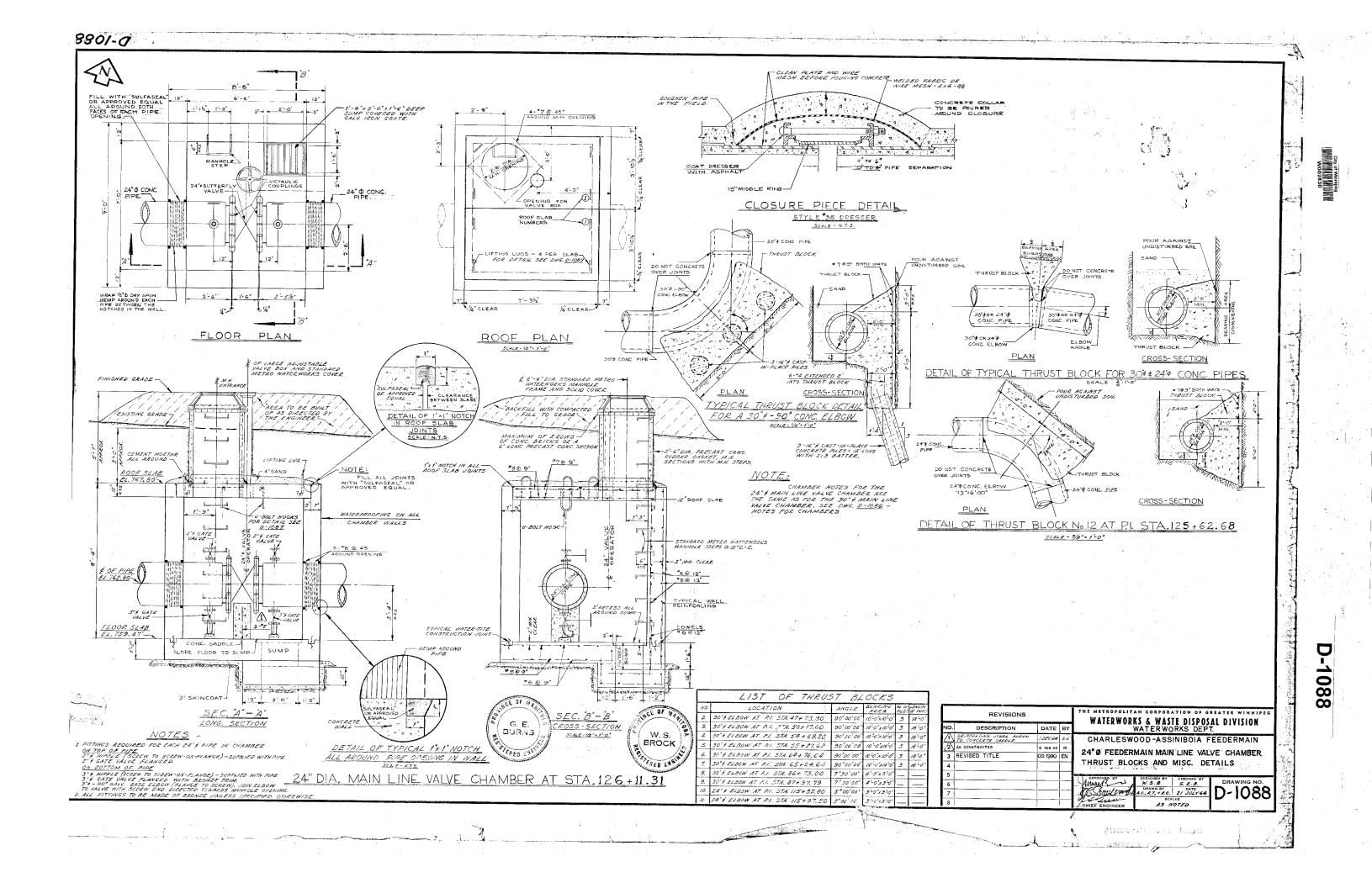
Record Drawings

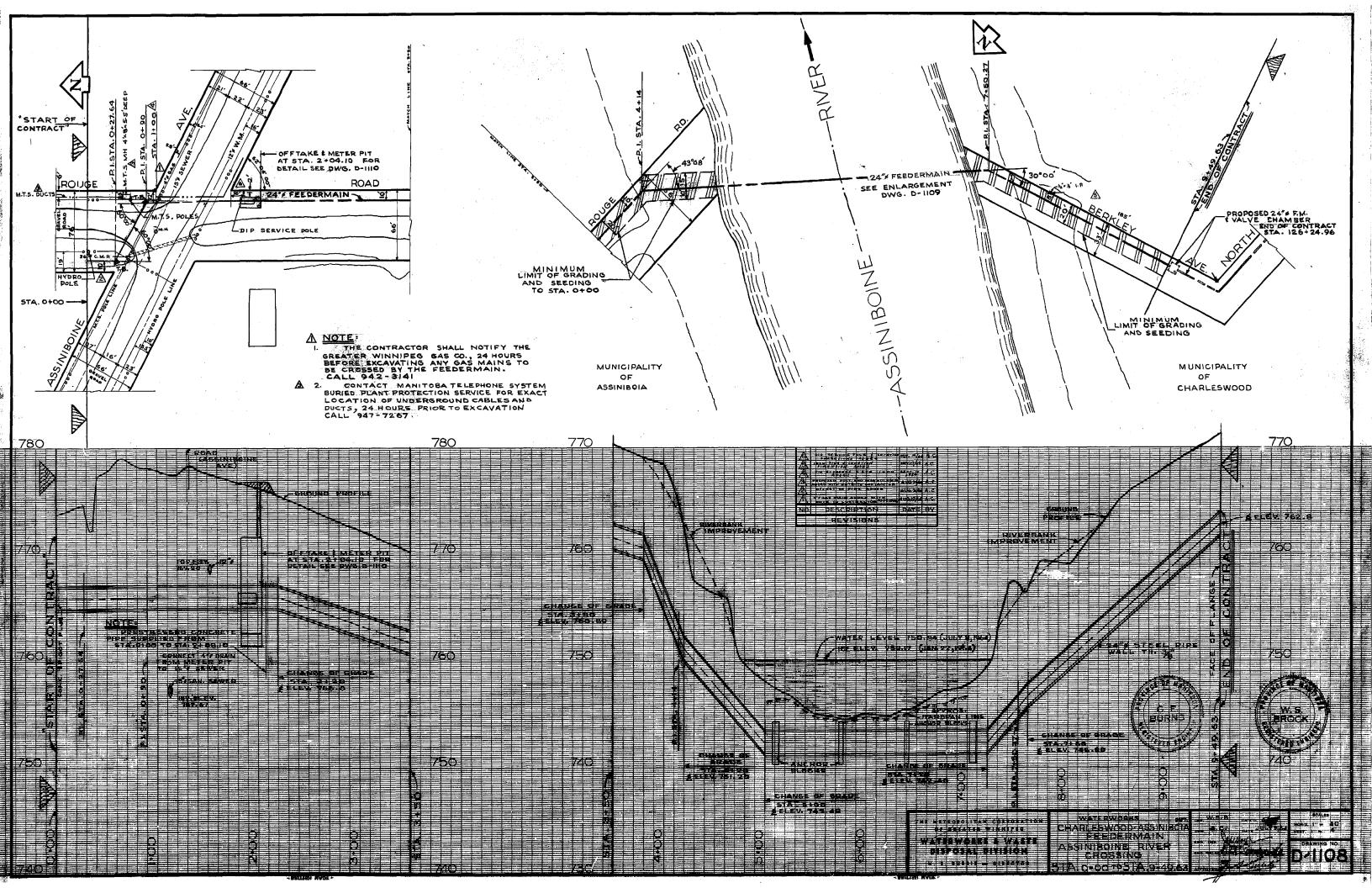


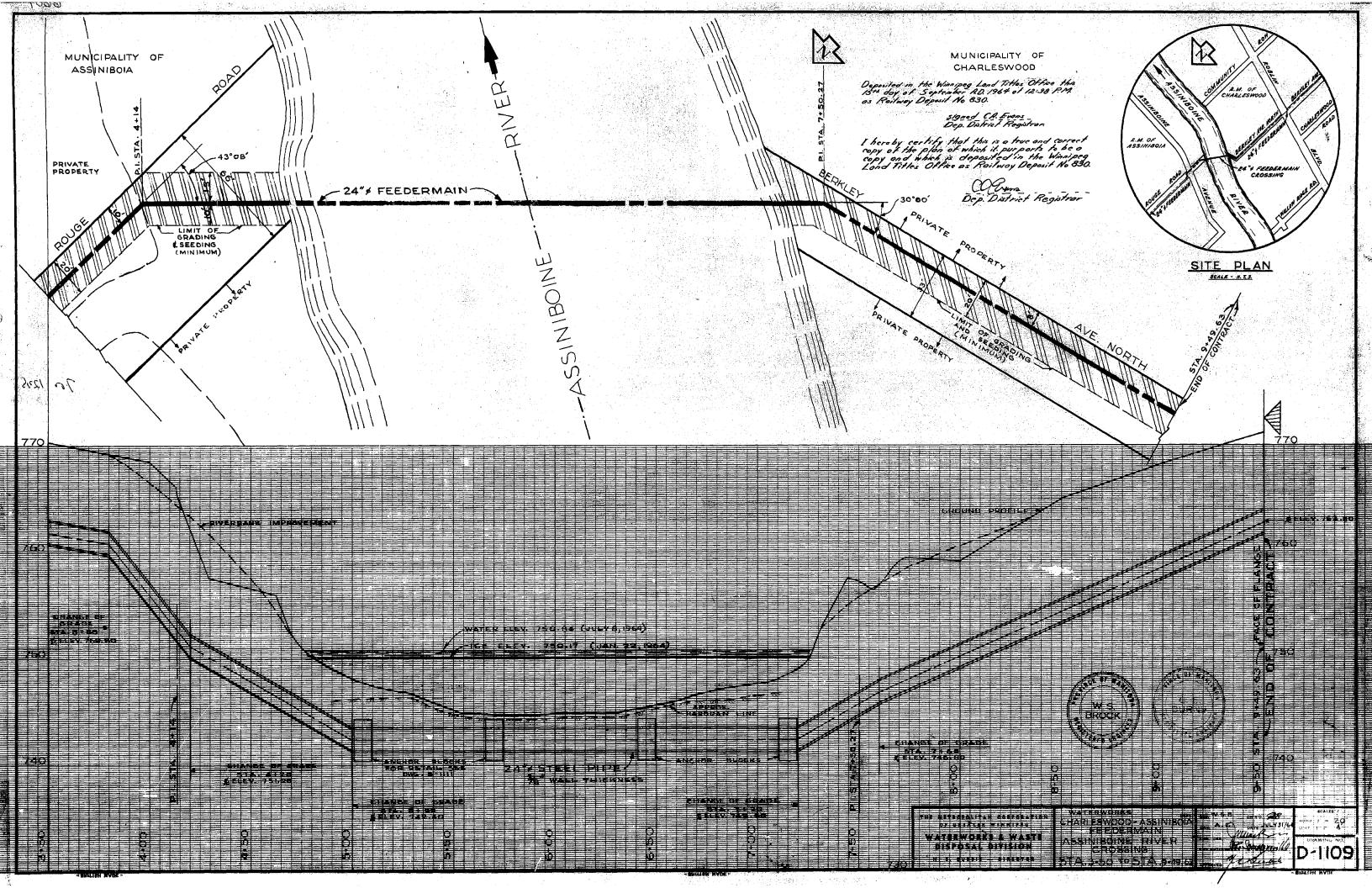
1.1 Dro. RIVER LOT 93 ISRTH LIMIT, OF RIVER LOT. 94 7. EXISTING BATE & WERE COMMER MUNROE AVE RIVER LOT 94 CITY OF EAST KILDONAN Rayaup 873 Dep. Distrist Registrat hereby certify that this is a true and correct print of the prew of which is arguinged in to be a prior and which is required in the winning Land thtles office as Railway I EERTIFY THAT A DUPLICATE COPY OF THIS PLAN WAS DEPOSITED IN THE REGISTRY OFFICE FOR THE DISTRICT OFFICE IN A B33 Given under my hard and sold of office this of WINNIPES, PROVINCE OF MANTOBA ON DAY of Sidey of COT & U.1964 Records Dep District Acquistre DEPUTY DISTRICT REGISTRAR 12. 8 760 S EXISTING MUNDOE AVE. EXISTING 7-10"X 10-6" MUNROE TRUNK SEWER NOTE: TOR CONNECTION & MOUNTICATIONS TO EXISTING MUNR DE PUNCING STATION REFER DWG NO. 505 \$ 506 LA ELEV. 788.6 (APPROX.) OF EXISTING 10 C.I. FORCEMAIN ALLEY. 125.5 3.4 720 C. E. SIBLING RNS HE METROPOLITEN CORPORATION OF GREATER WINHIPS REVISIONS WATERWORKS & WASEE DISPOSAL DIVISION-PERCRIP DATE RED RIVER CROSSING LICE LEVEL CHOD FROM 726.9 ROM MUNROL PUMPING STA. AS. CONSTRUCTEDEDES AC TO POLSON AVE. COMM. STA DRAWING NO. R.M. G. *SI*25. V.D & IB 28 SEP 64 503 P. Samani ENGINEER HOLT AO VENT 1- 8 NOTE FOR REGD PLAN ORIGINALIS NEED WITH WINNIPES LAND THE DEPT OP PUBLIC WORKS OTHEWA SEE SEPLA OF DWG. NO.




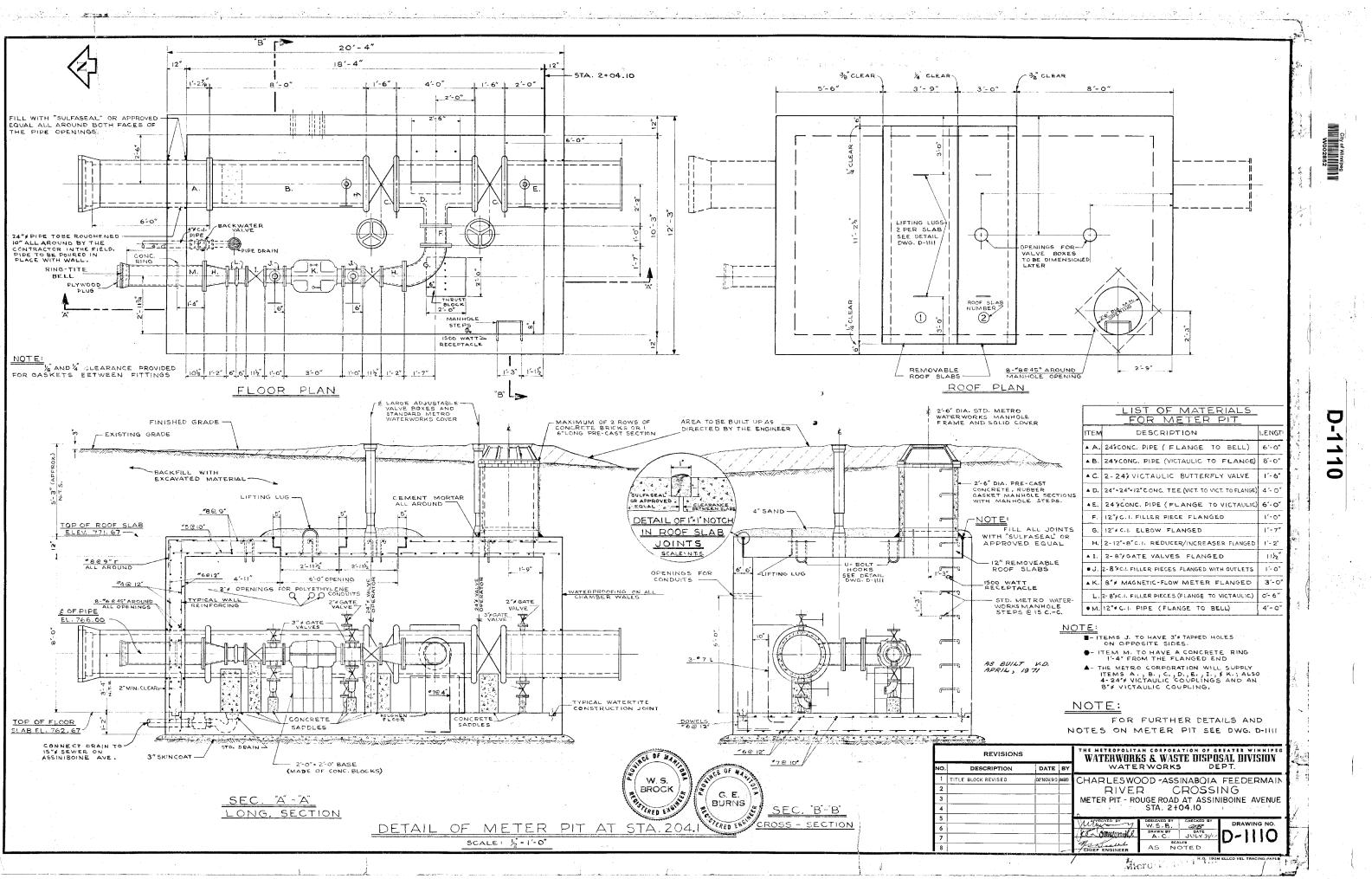


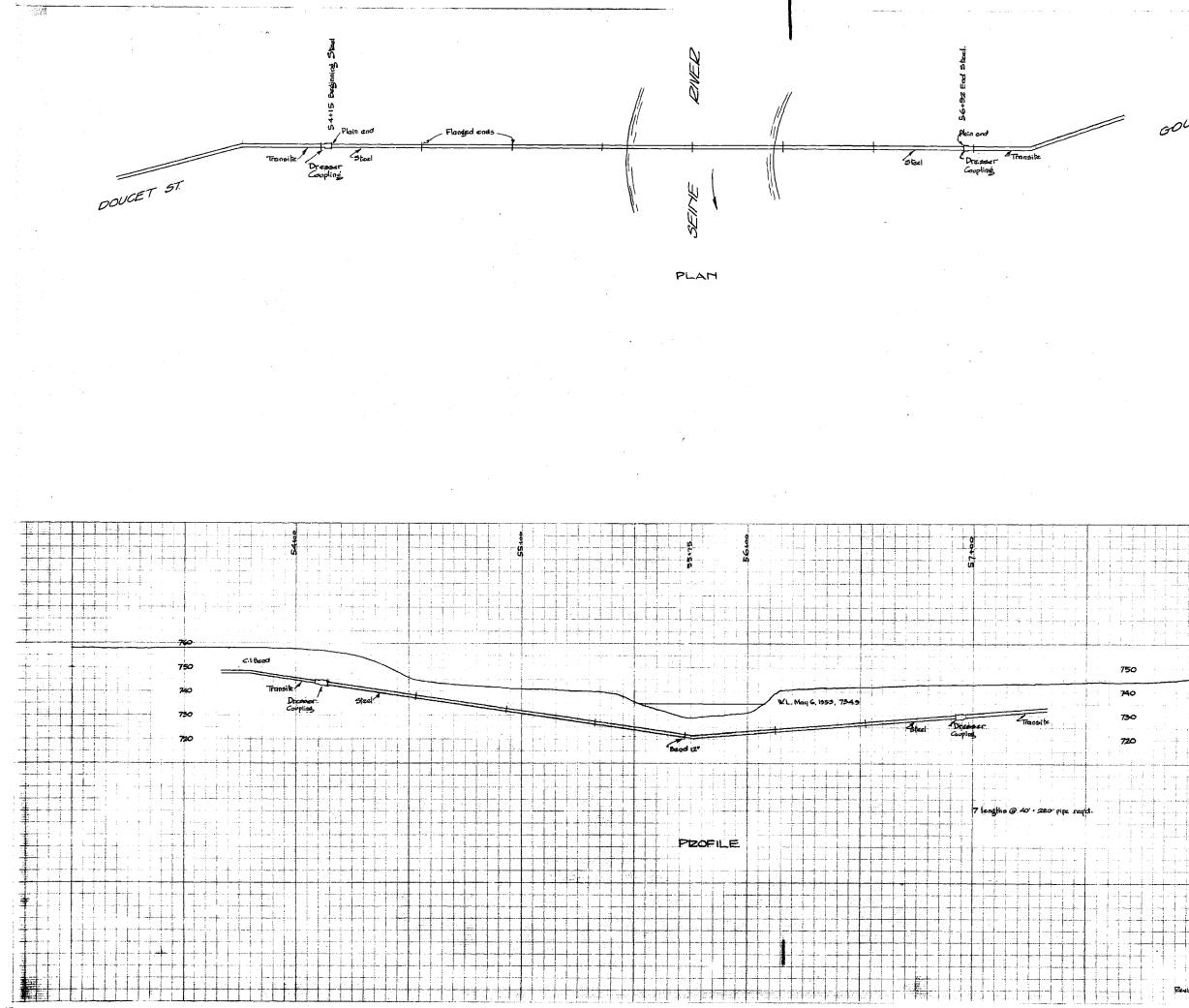












GOULET ST. + +· • ÷ i ini . . ••• • • • • • • ÷ 1.1.4 · · • i i ar GREATER WINNIPEG WATER DISTRICT ST.VITAL CONNECTION CROSSING _____ OF SEINE RIVER . Hoe. 1"=20" Ver. |" # 20 What Eening June 25.1583 D-619

