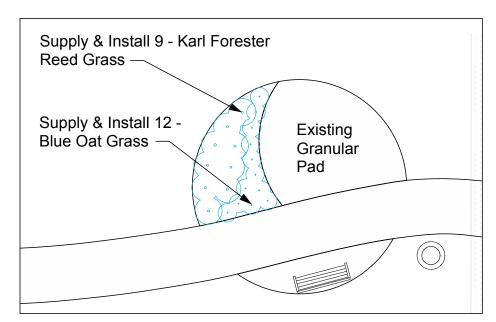
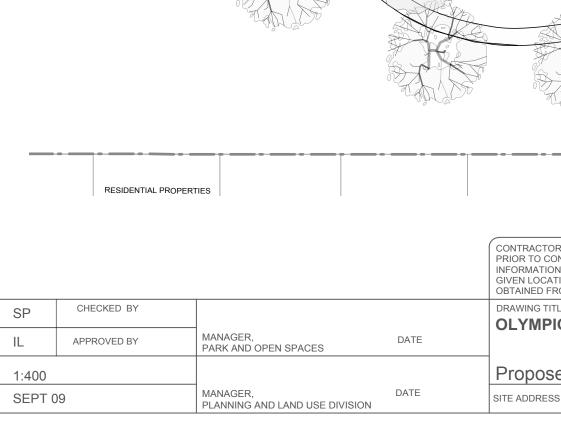
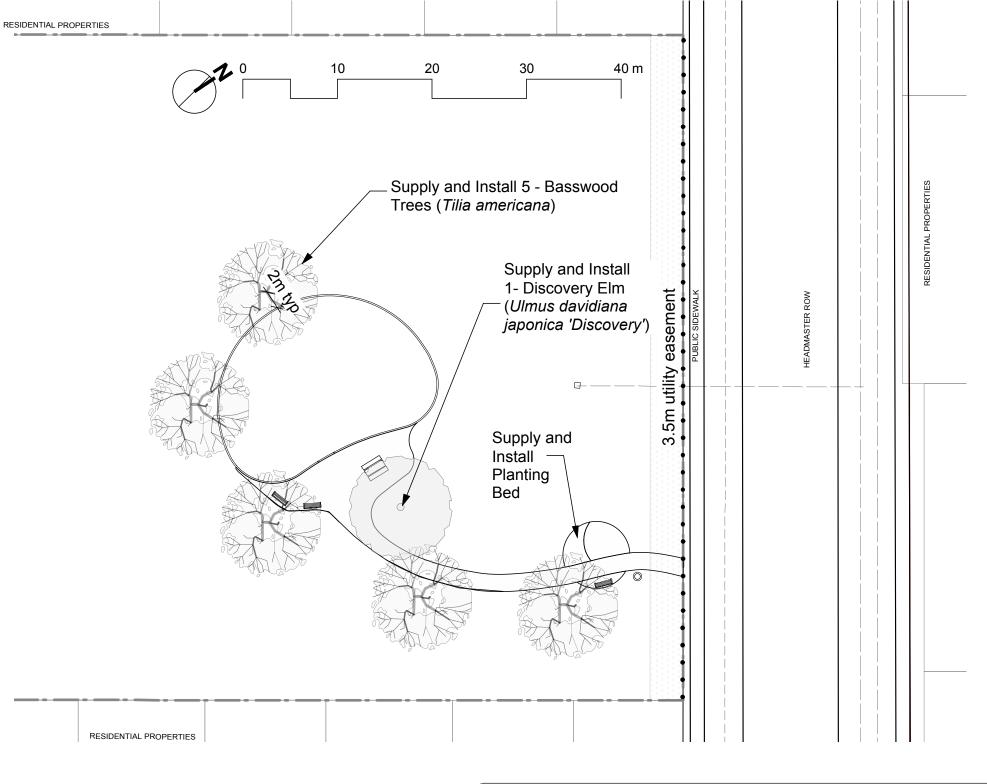


## **Planting Bed Planting Detail - NTS**



## **Planting Bed Planting Plan - NTS**





CONTRACTOR TO CONFIRM ALL DIMENSIONS AND REPORT ANY DISCREPANCIES TO CONTRACT ADMINISTRATOR PRIOR TO CONSTRUCTION. LOCATION OF UNDERGROUND STRUCTURES AS SHOWN ARE BASED ON THE BEST INFORMATION AVAILABLE BUT NO GUARANTEE IS GIVEN THAT ALL EXISTING UTILITIES ARE SHOWN OR THAT THE GIVEN LOCATIONS ARE EXACT. CONFIRMATION OF EXISTENCE AND EXACT LOCATION OF ALL SERVICES MUST BE OBTAINED FROM THE INDIVIDUAL UTILITIES BEFORE PROCEEDING WITH CONSTRUCTION.



THE CITY OF WINNIPEG Planning, Property and Development Department Planning and Land Use Division Unit 15 - 30 Fort Street, Winnipeg, MB, (R3C 4X5)

DESIGNED BY	SP	CHECKED BY		
DRAWN BY	IL	APPROVED BY	MANAGER, PARK AND OPEN SPACES	DATE
HORIZ. SCALE	IORIZ. SCALE			
VERT. SCALE 1:400				
DATE	SEPT 09		MANAGER, PLANNING AND LAND USE DIVISION	DATE

DRAWING TITLE DRAWING NO. **OLYMPIC PARK** 

O.19-E **Proposed Tree Planting** BID OPPORTUNITY NO.

712-2009