

-

EXISTING

SURVEY BAR

LEGEND - PLAN

NEW

EXISTING

LEGEND - PLAN

NEW

EXISTING

LEGEND - PROFILE

					-
				000.0	
				233.0	
				232.0	
				202.0	
\rightarrow \rightarrow \rightarrow	0	 \$			
×	·	·			_
				231.0	-
				230.0	
	1			230.0	
					_
	i				
RIM EL 31.63				229.0	-
/300 E INV 27.3	50				
/ 450 S INV 27.2					
450 N INV 27.2			00 (MA2001935		
	.00	43.7 OF 300 VC	CCS (MA2001935		
		@ 1.42%	(MH TO MH)	228.0	
				220.0	
				1	
•					_
		MH.29			
		RIM EL 31.50			
		300 E INV 27.54	n	227.0	-
		300 W INV 27.54			
MH.10		300 W IIW 27.34	iU		
RIM EL 31.63					
WEIR EL 27.500	14.0 C	OF 300 SDR 35 CS	6@1.21%		
300 E INV 27.370				226.0	
450 S INV 27.270				220.0	
450 N INV 27.270					
					-
375 SW INV 26.820	'				
				225.0	
	C76-V RCP OF				
SDR 35 PVC	; SRS @ 40.80	0%			
	H				
	ν ν			224.0	_
	<u>ц</u>				
	5 υ				
	<u>1</u> <u>7</u>				-
	C 23 P				
	Ж <mark>н</mark> 8			222.0	
	<u>⊸ ≥ 8</u>			223.0	
	8 8 9				
	0 6 4				
					1
	ϕ ϕ ϕ				
	1+000.000 SE PL KING ST 1+003.00 MH.29 1+004.50 300 CPLG				

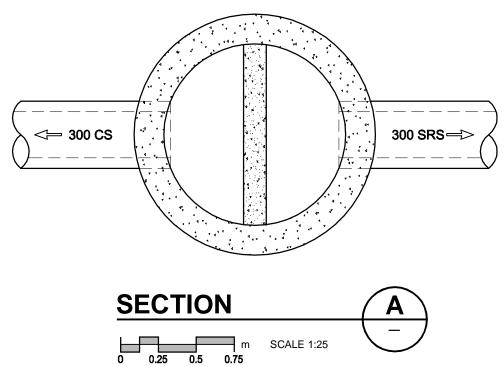
CONSTRUCTION NOTES:


1. FOR DETAILED TEST HOLE INFORMATION, SEE SPECIFICATION.

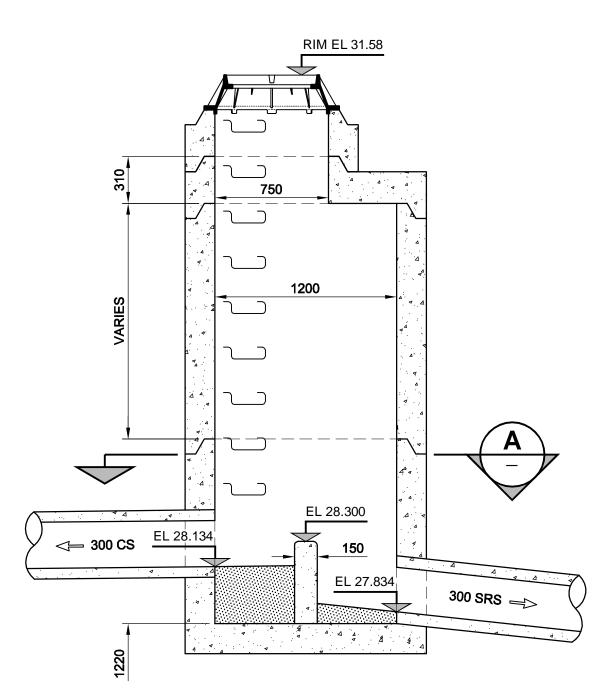
2. THE LOCATION OF ALL SERVICES IS TO BE CONFIRMED IN THE FIELD.

3. INSTALL NEW SEWERS AND CATCHBASIN LEADS BY TRENCHLESS METHODS WHEREVER POSSIBLE.

4. RENEW/REHABILITATE CATCHBASINS & RENEW CATCHBASIN LEADS WHERE NOTED.







MANHOLE 16 OVERFLOW DETAIL

m SCALE 1:25 0 0.25 0.5 0.75 TYPICAL MANHOLE REQUIREMENTS AS PER SD-010

Certifi	cate of A
AEC	COM Ca
. 4671	Date

150 WM	LOCATION APPROVED UNDERGROUND STRUCTURES						protected by modified in a	COM Canada Ltd. All Rights Res copyright law and may not be u any manner or for any purpose e	ised, reproduced or except with the written	PROFESSIONAL'S SE
X							copyright ha	of AECOM Canada Ltd. ("AECO as been assigned. AECOM acce		ISSUE / REVIS
300 LDS	SUPR. U/G STRUCTURES DATE							iability whatsoever, to any party relies on this document without		ISSUED FO
50 WWS	COMMITTEE						consent.			CONSTRUC
	NOTE:					DESIGNED	GEB	CHECKED	FMI	WAS SEALE
	LOCATION OF UNDERGROUND STRUCTURES AS SHOWN ARE BASED ON THE BEST					BY	ULD	BY	1 1411	A. NAGY
	INFORMATION AVAILABLE. BUT NO					DRAWN	KMB	APPROVED	BTW	AND DATE
	GUARANTEE IS GIVEN THAT ALL EXISTING UTILITIES ARE SHOWN OR THAT THE GIVEN					BY	NIND	BY		July 7, 200
	LOCATIONS ARE EXACT. CONFIRMATION OF					HOR. SCALE	1:250	RELEASED FOR		
	EXISTENCE AND EXACT LOCATION OF ALL							CONSTRUCTION	C. Boulet	CONSULTANT DRAV
	SERVICES MUST BE OBTAINED FROM THE INDIVIDUAL UTILITIES BEFORE PROCEEDING	0	ISSUED FOR CONSTRUCTION	09/07/06	KMB	VERT. SCALE	1:50			
NEW	WITH CONSTRUCTION.	NO.	REVISIONS	YY/MM/DD	BY	DATE	July 7, 2009	DATE	July 7, 2009	D265-177-05_01-C-10
		-								



